Appendix A

Historical Aerial Photographs




Table of Contents

Figure 1	Aerial Photograph - 2007
Figure 2	Aerial Photograph - August 20, 1980
Figure 3	Aerial Photograph - May 15, 1979
Figure 4	Aerial Photograph - July 28, 1976
Figure 5	Aerial Photograph - March 20, 1974
Figure 6	Aerial Photograph - July 13, 1973
Figure 7	Aerial Photograph - August 30, 1972
Figure 8	Aerial Photograph - March 10, 1970
Figure 9	Aerial Photograph - December 13, 1967
Figure 10	Aerial Photograph - June 27, 1960
Figure 11	Aerial Photograph - 1953 to 1960
Figure 12	Aerial Photograph - 1946
Figure 13	Aerial Photograph - Between 1936 and 1946
Figure 14	Aerial Photograph - Between 1936 and 1946 (2)
Figure 15	Aerial Photograph - 1936




















figure 3

AERIAL PHOTOGRAPH - MAY 15, 1979

Occidental Chemical Corporation, Tacoma, Washington










figure 4




















figure 7

AERIAL PHOTOGRAPH - AUGUST 30, 1972

Occidental Chemical Corporation, Tacoma, Washington








figure 8
AERIAL PHOTOGRAPH - MARCH 10, 1970
Occidental Chemical Corporation, Tacoma, Washington








figure 9








figure 10






figure 11








figure 12

AERIAL PHOTOGRAPH - 1946

Occidental Chemical Corporation, Tacoma, Washington





figure 13





figure 14

