

Public Participation Plan Seattle DOT Dexter Parcel Site 615 Dexter Ave N, Seattle, WA

Facility Site ID: 81735 Cleanup Site ID: 14785

Publication and Contact Information

This plan is available on the Department of Ecology's website at: Ecology's Seattle DOT Dexter Parcel Webpage

For more information contact:

Northwest Regional Office 15700 Dayton Ave N Shoreline, WA 98133

Washington State Department of Ecology — <u>Department of Ecology Homepage</u>

•	Headquarters, Olympia	360-407-6000
•	Northwest Regional Office, Shoreline	206-594-0000
•	Southwest Regional Office, Olympia	360-407-6300
•	Central Regional Office, Union Gap	509-575-2490
•	Eastern Regional Office, Spokane	509-329-3400

To request ADA accommodation including materials in a format for the visually impaired, call Ecology at (360) 407-6831 or visit <u>Department of Ecology's Accessibility Homepage</u>. People with impaired hearing may call Washington Relay Service at 711. People with speech disability may call TTY at 877-833-6341.

Public Participation Plan

Seattle DOT Dexter Parcel Site

Toxics Cleanup Program
Northwest Region
Washington State Department of Ecology
Shoreline, Washington

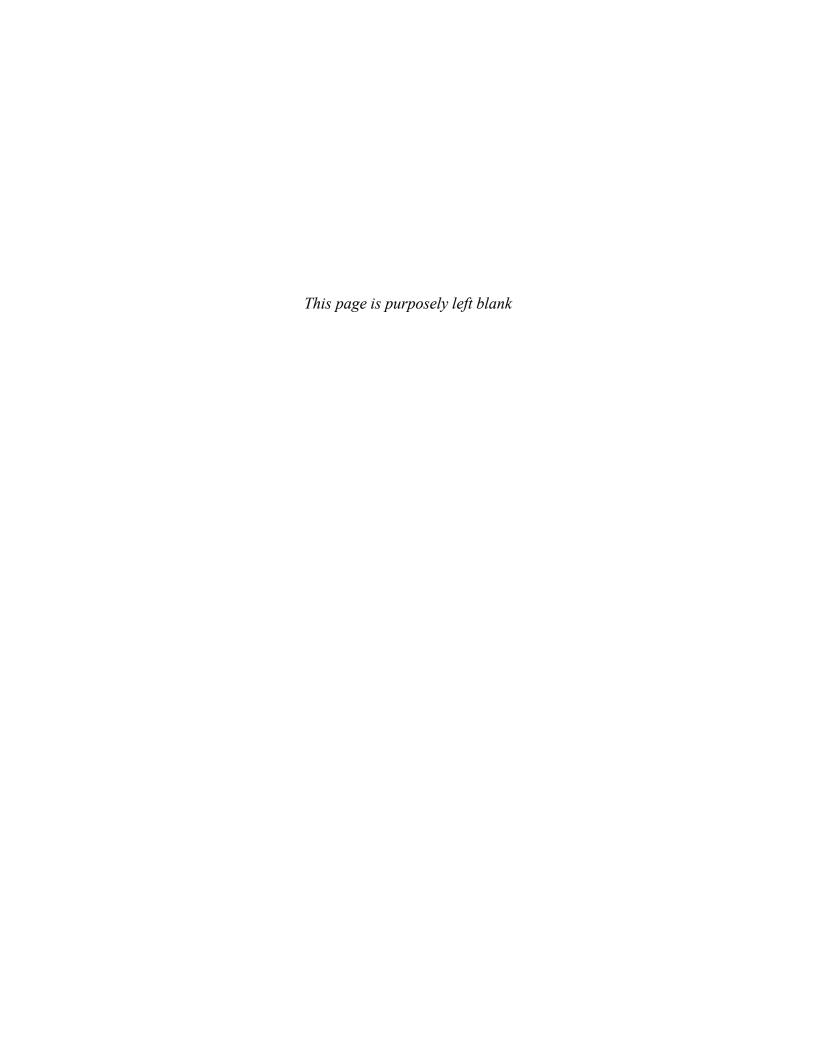





Table of Contents

Public Involvement in Contamination Cleanup	1
Site contacts	1
Ecology	1
Prospective Purchaser	1
Public Participation Grants	2
Washington's Cleanup Laws	2
Model Toxics Control Act (MTCA)	2,3
State Environmental Policy Act	4
Site History and Information	
Future Property Use	5
Investigation & Contamination	5
Proposed Cleanup Actions	5
Community Profile	6
EPA Environmental Justice Screens of community	7-13
Public Participation Activities	
How we share information with the community	14
Postal mailing list	14
Site Register	15
Newspaper display ads or legal notices	15
Email lists	15
Ecology's website and social media platforms	15
Document repositories	
Signs around the cleanup site	16
How to share information with us	
Public comment periods	16
Public events	
Plan Amendments	17



Public Involvement in Contamination Cleanup

The Washington State Department of Ecology (Ecology) developed this Public Participation Plan (Plan) in cooperation with SLP 615 Dexter LLC, a prospective purchaser seeking an ownership interest in the Seattle DOT Dexter Parcel Site (Site). SLP 615 Dexter LLC intends to purchase, clean up, and redevelop a tax parcel that contains a portion of the Site, and to perform additional remedial actions to cleanup a portion of the Site beneath an adjacent alley. The purpose of the Plan is to promote meaningful community involvement during cleanup.

This Plan describes ways Ecology will inform the public about contamination investigations and cleanup options throughout the cleanup process. Ecology encourages the public to learn about and get involved in decision-making opportunities. It identifies how and when the public can get involved during different stages of the investigation and cleanup of contamination.

This Plan was developed for the Prospective Purchaser Consent Decree (PPCD) and associated documents for the Site.

Site contacts

To be included in the site record, comments about the cleanup process must be submitted during comment periods. Questions and informal comments or information about the site's history are welcome anytime.

Ecology

Northwest Regional Office 15700 Dayton Ave N Shoreline WA 98133

Tena Seeds, Project Manager tena.seeds@ecy.wa.gov 425-457-3143

Kelsey Ketcheson, Outreach Specialist kelsey.ketcheson@ecy.wa.gov 425-240-4353

Prospective Purchaser

SLP 615 Dexter LLC 400 Dexter Ave N, Suite 200 Seattle, WA 98109

Christian Gunter, Senior Vice President cgunter@are.com
206-408-1550

Gina Plantz, Consultant

<u>GPlantz@haleyaldrich.com</u>

603-391-3319

Public Participation Grants

Grants may be available to neighborhood committees, non-profits, and other groups interested in the site. For contaminated sites, these funds can be used to:

- Hire an expert to help interpret technical information 1
- Conduct activities that enhance the public's understanding of, and participation in, the cleanup process

For more information about public participation grants, please contact Faith Wimberley at 425-275-7285 or <u>faith.whimberley@ecy.wa.gov</u>, or visit the <u>Public Participation Grant website</u>.²

Washington's Cleanup Laws

Ecology uses the Model Toxics Control Act (MTCA) and accompanying regulations for cleanup activities. This plan is required under MTCA, a law that passed in 1989. MTCA provides guidelines for contaminated site cleanup in Washington State and sets standards to ensure the cleanup protects human health and the environment.

Model Toxics Control Act (MTCA)

MTCA began as a grassroots citizen's initiative in 1988, and started the process of systematically cleaning up contaminated sites in Washington. Under MTCA, a current or past property owner or operator may be held responsible for cleaning up contamination on, or coming from, their property to standards that are safe for human health and the environment.

Ecology enacts MTCA and oversees cleanups in the state and issues regulations and guidance governing those cleanups. The regulations are found in Chapter 173-340 Washington
Administrative Code (WAC). Ecology investigates reports of property contamination, and if the contamination is seen as a significant threat to human health or the environment, the contaminated property is placed on the Hazardous Sites List, and the cleanup process begins.

A public participation is an important part of cleanup under the MTCA process. Participation needs are assessed at each cleanup site according to the level of public interest and the degree of

2

¹ Ecology currently does not have a citizen technical advisor for providing technical assistance to citizens on issues related to the investigation and cleanup of the site.

² ecology.wa.gov/About-us/How-we-operate/Grants-loans/Find-a-grant-or-loan/Public-participation-grants

³ https://fortress.wa.gov/ecy/publications/publications/9406.pdf

risk posed by the contamination. Individuals who live near the site, community groups, businesses, government, other organizations, and interested parties have the opportunity to get involved by commenting on the cleanup process. Under MTCA, the cleanup process generally includes five phases. Each phase includes an opportunity for the public to review and comment.

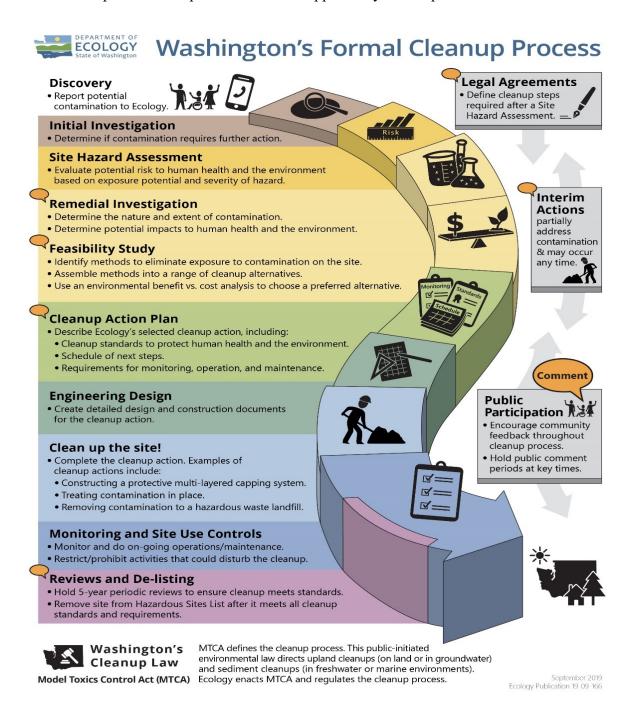


Figure 1. Steps in Washington's Cleanup Process

State Environmental Policy Act

The State Environmental Policy Act (SEPA) is followed during review and development of the cleanup action plan.

Site History and Information

The Seattle DOT Dexter Parcel Site is generally located at 615 Dexter Avenue North (Property) in the South Lake Union neighborhood of Seattle. The Property is 0.56 acres and bounded to the north by Roy St, to the south by an alley, to the east by Dexter Ave N, and to the west by Aurora Ave N. Contamination at the Site is present on a portion of the Property and extends into the south-adjacent alley.

Private residences existed on the Property until the early 20th century. In the 1920s, a building was constructed on the southern portion of the Property, and later expanded to the north and east in the 1940s. Various commercial and light industrial businesses occupied the building, including sandpaper, hardwood flooring and woodworking companies, a coated wall board manufacturer, a plastic mixing and storage facility, and a



Figure 2. Gas and auto repair station located in northeast portion of current site around 1930. Photo credit: Puget Sound Archives

restaurant. Most recently, a copier sales and service business occupied the building. A fueling and service station also operated on the Property during the 1930s and 1940s (see Figure 1).



Figure 3. Existing building and parking at 615 Dexter Ave N.

In 2005, a fire destroyed a portion of the main building. A parking lot replaced the damaged structure.

Currently, there is a parking lot and warehouse on the Property. Proposed redevelopment plans include demolishing the existing building and constructing a residential tower that will include a mix of market rate and income-restricted units.

Future Property Use

The Property is planned to be redeveloped with an 18-story tower and a below-grade parking garage that will encompass the entire footprint of the Property. Two levels of below-grade parking are planned. The building will be a multi-family residential tower and will include a mix of units including market rate and income-restricted units ranging from 60 to 85 percent Area Median Income. Redevelopment is expected to begin in 2023 and is expected to be completed by 2024.



Figure 4. Image of proposed redevelopment. Credit: Alexandria Real Estate Equities, Inc.

Investigation & Contamination

Remedial investigation of the Site found the following contaminants in soil and groundwater:

Soil:

• Gasoline-range petroleum hydrocarbons

Groundwater:

- Gasoline-range and diesel-range petroleum hydrocarbons
- Benzene

These contaminants are present at levels that exceed allowable standards under MTCA and will be addressed during cleanup of the Site.

Proposed Cleanup Actions

A feasibility study (FS) conducted for the Site developed three cleanup alternatives that were evaluated based on permanence, effectiveness, protectiveness, implementability, short- and long-term risk, public concerns, and cost. From that evaluation, a preferred alternative was identified and developed into a draft Cleanup Action Plan (CAP). The preferred alternative consists of the following actions to clean up the contaminated areas of the Site:

- Excavating contaminated soil and groundwater within the redevelopment excavation area on the Property and transporting it off-site for treatment and/or disposal.
- Injecting oxygen-release compound (ORC) into the contaminated area within the adjacent alley to enhance *in situ* bioremediation processes.

- Implementing monitored natural attenuation for remaining contamination in the alley and for any residual contaminated groundwater that may remain on the Property below the planned redevelopment excavation.
- Installing a vapor barrier to protect occupants of the new building from exposures to remaining contamination until concentrations decrease to protective levels.
- Maintaining a protective cap over remaining contamination at the Site.
- Implementing institutional controls to maintain the protective barriers and place restrictions on land use to prevent exposures to remaining contamination until concentrations decrease to protective levels.
- Performing compliance monitoring and maintenance.

The draft CAP also includes contingency actions that would be implemented if additional contamination is discovered beneath the existing building following its removal, and contingency actions to facilitate more rapid remediation of contaminated groundwater in the alley if monitored trends indicate that full compliance would not be met within the estimated restoration time frame. Implementation of this cleanup action will address the cleanup action objectives for the Site.

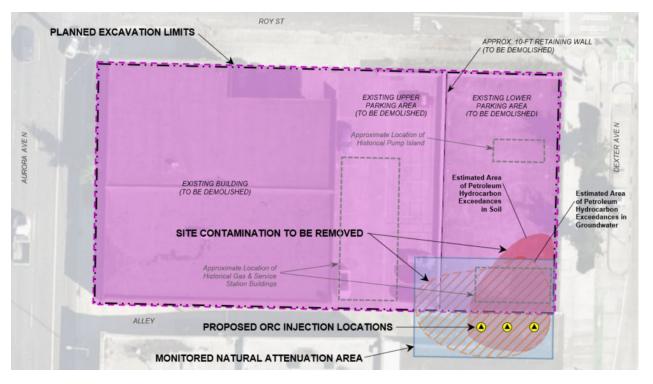
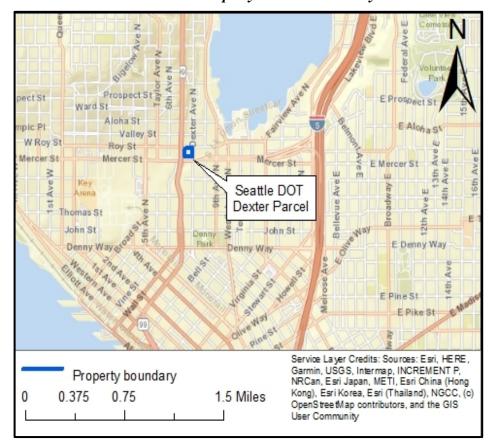


Figure 5. Map of Site showing the location of historical and existing structures, contaminated areas, and the planned excavation area. The area of soil contaminated by petroleum hydrocarbons is shown in solid red. The area of groundwater contaminated by petroleum hydrocarbons is shown in red lines. The planned excavation area is within the dashed purple lines. An area planned for monitored natural attenuation is in blue. Planned treatment injection locations are represented by yellow and black symbols.

Community Profile

The Environmental Protection Agency (EPA) has developed a new environmental justice (EJ) mapping and screening tool called EJSCREEN. It is based on nationally consistent data and an approach that combines environmental and demographic indicators in maps and reports. Ecology uses this information to tailor its communications to particular needs of a community, including: develop language translations, identify the need for interpreters, and generate other information for the community. Ecology translates materials like factsheets into languages that are spoken by 5 percent or more of the local community.

In the area of the Seattle DOT Dexter Parcel Site, the data indicate that Spanish is spoken by 3 percent of households, and Chinese by 4 percent. Therefore, Ecology will be providing factsheets and community information in those languages.



Seattle DOT Dexter Parcel Property & Seattle Vicinity

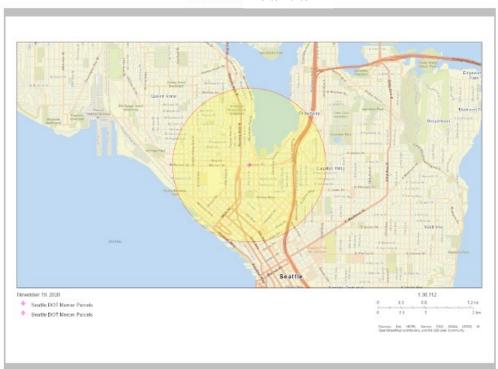


EJSCREEN Report (Version 2019)



1 miles Ring Centered at 47.624680,-122.341082, WASHINGTON, EPA Region 10

Approximate Population: 62,120 Input Area (sq. miles): 3.14 Seattle DOT Dexter Parcel





EJSCREEN Report (Version 2019)



1 miles Ring Centered at 47.624680,-122.341082, WASHINGTON, EPA Region 10

Approximate Population: 62,120 Input Area (sq. miles): 3.14 Seattle DOT Dexter Parcel

Selected Variables	Value	State Avg.	%ile in State	EPA Region Avg.	%ile in EPA Region	USA Avg.	%ile in USA
--------------------	-------	---------------	------------------	-----------------------	--------------------------	-------------	----------------

Demographic Indicators							
Demographic Index	26%	29%	53	29%	53	36%	44
Minority Population	34%	30%	64	27%	70	39%	54
Low Income Population	19%	28%	37	31%	30	33%	30
Linguistically Isolated Population	2%	4%	58	3%	63	4%	59
Population With Less Than High School Education	2%	9%	21	9%	18	13%	14
Population Under 5 years of age	2%	6%	12	6%	12	6%	13
Population over 64 years of age	8%	14%	24	15%	22	15%	23



EJSCREEN ACS Summary Report



Location: User-specified point center at 47.624680, -122.341082

Ring (buffer): 1-miles radius

Description: Seattle DOT Dexter Parcel

Summary of ACS Estimates	2013 - 2017
Population	62,120
Population Density (per sq. mile)	22,543
Minority Population	21,035
% Minority	34%
Households	40,353
Housing Units	43,991
Housing Units Built Before 1950	10,743
Per Capita Income	69,496
Land Area (sq. miles) (Source: SF1)	2.76
% Land Area	87%
Water Area (sq. miles) (Source: SF1)	0.40
% Water Area	13%

	2013 - 2017 ACS Estimates	Percent	MOE (±)
Population by Race			
Total	62,120	100%	755
Population Reporting One Race	58,035	93%	1,795
White	43,473	70%	508
Black	2,848	5%	251
American Indian	300	0%	104
Asian	10,549	17%	611
Pacific Islander	149	0%	73
Some Other Race	716	1%	248
Population Reporting Two or More Races	4,086	7%	558
Total Hispanic Population	3,644	6%	262
Total Non-Hispanic Population	58,476		
White Alone	41,085	66%	507
Black Alone	2,735	4%	240
American Indian Alone	255	0%	104
Non-Hispanic Asian Alone	10,511	17%	611
Pacific Islander Alone	149	0%	73
Other Race Alone	178	0%	102
Two or More Races Alone	3,563	6%	547
Population by Sex			
Male	34,648	56%	614
Female	27,472	44%	348
Population by Age			
Age 0-4	1,402	2%	132
Age 0-17	3,002	5%	268
Age 18+	59,118	95%	729
Age 65+	5,222	8%	183

Data Note: Detail may not sum to totals due to rounding. Hispanic population can be of any race. N/A means not available. Source: U.S. Census Bureau, American Community Survey (ACS) 2013 - 2017

November 19, 2020 1/3



EJSCREEN ACS Summary Report



Location: User-specified point center at 47.624680, -122.341082

Ring (buffer): 1-miles radius

Description: Seattle DOT Dexter Parcel

	2013 - 2017 ACS Estimates	Percent	MOE (±)
Population 25+ by Educational Attainment			
Total	52,674	100%	577
Less than 9th Grade	468	1%	127
9th - 12th Grade, No Diploma	848	2%	160
High School Graduate	3,539	7%	134
Some College, No Degree	10,690	20%	246
Associate Degree	2,669	5%	155
Bachelor's Degree or more	37,129	70%	573
Population Age 5+ Years by Ability to Speak English			
Total	60,718	100%	745
Speak only English	47,895	79%	516
Non-English at Home ¹⁺²⁺³⁺⁴	12,823	21%	635
¹ Speak English "very well"	10,409	17%	518
² Speak English "well"	1,800	3%	183
3Speak English "not well"	567	1%	302
⁴Speak English "not at all"	47	0%	49
3+4Speak English "less than well"	614	1%	302
2+3+4Speak English "less than very well"	2,414	4%	353
Linguistically Isolated Households*			
Total	967	100%	106
Speak Spanish	103	11%	105
Speak Other Indo-European Languages	259	27%	66
Speak Asian-Pacific Island Languages	419	43%	78
Speak Other Languages	186	19%	78
Households by Household Income			
Household Income Base	40.353	100%	332
< \$15,000	3,898	10%	177
\$15,000 - \$25,000	2,455	6%	158
\$25,000 - \$50,000	6,346	16%	243
\$50,000 - \$75,000	5,394	13%	172
\$75,000+	22,260	55%	440
Occupied Housing Units by Tenure			
Total	40,353	100%	332
Owner Occupied	8,851	22%	204
Renter Occupied	31.502	78%	321
Employed Population Age 16+ Years			
Total	59,236	100%	608
In Labor Force	48,036	81%	558
Civilian Unemployed in Labor Force	1,920	3%	161
Not In Labor Force	11,200	19%	

Data Note: Datail may not sum to totals due to rounding. Hispanic population can be of anyrace. N/A means not available. Source: U.S. Census Bureau, American Community Survey (ACS) *Households in which no one 14 and over speaks English "very well" or speaks English only.

November 19, 2020 2/3



EJSCREEN ACS Summary Report



Location: User-specified point center at 47.624680, -122.341082

Ring (buffer): 1-miles radius

Description: Seattle DOT Dexter Parcel

	2013 - 2017 ACS Estimates	Percent	MOE (
pulation by Language Spoken at Home*			
tal (persons age 5 and above)	61,193	100%	70
English	48,315	79%	64
Spanish	1,677	3%	20
French	827	1%	32
French Creole	N/A	N/A	N/
Italian	N/A	N/A	N.
Portuguese	N/A	N/A	N
German	676	1%	10
Yiddish	N/A	N/A	N
Other West Germanic	N/A	N/A	N
Scandinavian	N/A	N/A	N
Greek	N/A	N/A	N
Russian	N/A	N/A	N
Polish	N/A	N/A	N
Serbo-Croatian	N/A	N/A	N
Other Slavic	N/A	N/A	N
Armenian	N/A	N/A	N
Persian	N/A	N/A	N
Gujarathi	N/A	N/A	N
Hindi	N/A	N/A	N
Urdu	N/A	N/A	N
Other Indic	N/A	N/A	N
Other Indo-European	2,804	5%	3
Chinese	2,359	4%	4
Japanese	N/A	N/A	N
Korean	429	1%	2
Mon-Khmer, Cambodian	N/A	N/A	N
Hmong	N/A	N/A	N
Thai	N/A	N/A	N
Laotian	N/A	N/A	N
Vietnamese	197	0%	
Other Asian	1,871	3%	4
Tagalog	234	0%	1
Other Pacific Island	N/A	N/A	N
Navajo	N/A	N/A	N
Other Native American	N/A	N/A	N
Hungarian	N/A	N/A	N
Arabic	416	1%	5
Hebrew	N/A	N/A	N
African	N/A	N/A	N
Other and non-specified	703	1%	1
Total Non-English	12.878	21%	96

Data Note: Detail may not sum to totals due to rounding. Hispanic popultion can be of any race. N/A meansnot available. Source: U.S. Census Bureau, American Community Survey (ACS) 2013 - 2017. *Population by Language Spoken at Home is available at the census tract summary level and up.

November 19, 2020 3/3

11

Public Participation Activities

Members of the public may ask questions, submit informal comments, or share site information at any time. Interested parties do not need to wait for a formal public comment period to contact Ecology.

However, to be included in the formal site record, comments about the site investigation, cleanup alternatives, or cleanups must be submitted during formal comment periods. In addition, the public is invited to review site documents before they become final. This is the most direct and influential way to learn more about the site and be involved in the cleanup's decision-making.

How we share information with the community

During specific stages of the cleanup, Ecology will mail notices about public comment periods to addresses surrounding the site. The mailing list area will vary depending on the type of contamination and where it is located, but the list will at least include addresses within a 1/4-mile radius of the site and other interested organizations and individuals. These notices will provide general information about the site, contact information for submitting comments, and times and locations of public meetings or hearings or how to request one if not yet scheduled.

Ecology may also develop documents outside of comment periods to keep the community updated on the site's status. These informational documents will be available online and at document repositories. Print copies may be mailed to the nearby community if we feel the message warrants the associated cost and resources.

Comment period notices and other site announcements may also be posted in various locations throughout the community (for example, local businesses, schools, libraries).

Postal mailing list

Ecology maintains a mailing list that includes addresses within the neighborhoods of Seattle, relevant local, state, and federal government contacts, and other interested parties.

These people receive public comment notices when draft documents are available.

We will add additional individuals, organizations, and other interested parties to the mailing list as requested. If you would like to be added to the mailing list for this site, please contact Kelsey Ketcheson at 425-240-4353 or kelsey.ketcheson@ecy.wa.gov.

Site Register

Public comment periods, events, and other cleanup notices are published in Ecology's <u>Site</u> <u>Register</u>. ⁴ To receive the <u>Site Register</u> by email, please contact Sarah Kellington at 360-407-7466 or sarah.kellington@ecy.wa.gov, or subscribe online. ⁵

Newspaper display ads or legal notices

We announce public comment periods and events in ads or notices published in *The Seattle Times*. We will also publish notice on our <u>Public Input & Events Listing</u>.⁶

Email lists

Ecology maintains an email list to update interested persons about this site. If you would like to be added to the email list for this site, please email Kelsey Ketcheson at kelsey.ketcheson@ecy.wa.gov.

Ecology's website and social media platforms

We maintain a website for the <u>Seattle DOT Dexter Parcel Site</u>. The website provides site information, and you may download cleanup documents.

We may also share information about cleanup sites through <u>news releases</u>, <u>our ECOconnect blog</u>, <u>and social media</u>.⁸

13

⁴ ecology.wa.gov/Regulations-Permits/Guidance-technical-assistance/Site-Register-lists-and-data

⁵ http://listserv.wa.gov/cgi-bin/wa?SUBED1=siteregister&A=1

⁶ ecology.wa.gov/Events/Search/Listing

⁷ https://fortress.wa.gov/ecy/gsp/Sitepage.aspx?csid=14785

⁸ ecology.wa.gov/About-us/Get-to-know-us/News

Document repositories

During public comment periods, documents will be made available at the Ecology Northwest Regional Office by upon request. Please contact NWRO Central Records at 206-594-0016 or nwro public request@ecy.wa.gov to schedule an appointment.

Documents are available on the Seattle DOT Dexter Parcel Cleanup Site website: http://bit.ly/Ecology-DexterParcel

Signs around the cleanup site

We may also install signs displaying information about project status, traffic impacts, and health risks around the cleanup site.

How to share information with us

At minimum, MTCA requires 30-day public comment periods for certain draft cleanup documents and 14-day comment periods for SEPA documents. SEPA documents are often made available for review with other cleanup documents. We may hold comment periods longer than 30 days.

We may also identify public concerns and cleanup goals by meeting with and soliciting information from interested community members and organizations. To collaborate with us about this site, contact Tena Seeds at 425-457-3143 or tena.seeds@ecy.wa.gov.

Public comment periods

Formal 30-day comment periods allow interested members of the public to comment on draft documents, legal agreements, and proposed cleanup actions. If there is significant interest, Ecology may extend the public comment period. When Ecology oversees SEPA determinations, we hold comment periods for at least two weeks.

Following a comment period, we publish all the input we received and respond to significant comments and questions. If the comments result in significant changes to the cleanup documents, then the documents will be revised and re-issued for public review. If the comments do not result in significant changes, then they become final.

Public events

We hold public meetings, workshops, open houses, and public hearings based on community interest. If we have not scheduled a meeting during a public comment period, we will hold one if 10 people request it, and this may cause us to extend a public comment period so the meeting occurs during it.

Events are held at locations close to the Site that meet Americans with Disabilities Act standards, or, in consideration of public health and safety, online. Public meetings, workshops, open houses, and hearings are always announced in advance using a variety of methods.

Plan Amendments

Ecology developed this plan following MTCA regulations (WAC 173-340-600). We review it as the cleanup progresses and amend it as necessary. You may suggest amendments to Kelsey Ketcheson at 425-240-4353 or kelsey.ketcheson@ecy.wa.gov.

This plan includes information for the public regarding opportunities for public involvement and comment. The outreach activities discussed in this section reflect Ecology's current plans for keeping the public informed and providing ways for those interested in the Site to communicate their concerns and questions to us.

If you feel the planned outreach activities and mechanisms described in this plan are insufficient, or should otherwise be modified, we will work to find solutions. New outreach activities or outreach tools established as a result can be implemented right away, with or without amending this plan.