



Western Port Angeles Harbor

Remedial Investigation/ Feasibility Study Work Plan

Prepared for

Port of Port Angeles 338 W. First Street Port Angeles, Washington 98362

> Georgia-Pacific LLC 133 Peachtree Street NE Atlanta, Georgia 30303

Nippon Paper Industries USA Co., Ltd. P. O. Box 271 Port Angeles, Washington 98362

City of Port Angeles P.O. Box 1150 Port Angeles, Washington 98362

> Merrill & Ring 813 E. 8th Street Port Angeles, WA 98362

> > May 20, 2013

FINAL





Western Port Angeles Harbor

Remedial Investigation/ Feasibility Study Work Plan

Prepared for

Port of Port Angeles Georgia-Pacific LLC Nippon Paper Industries USA Co., Ltd. City of Port Angeles Merrill & Ring

FLOYD | SNIDER Exponent*

ANCHOR
QEA :::

Integral

Consulting inc.

May 20, 2013

FINAL

Table of Contents

1.0	Intro	duction		1-1
2.0	Site	Descrip	tion and History	2-1
	2.1	PRE-IN	NDUSTRIAL HARBOR CONDITIONS	2-1
	2.2	WORK	PLAN SCOPE	2-1
	2.3	HARBO	OR DEVELOPMENT TIMELINE	2-1
	2.4	HISTO	RICAL AND CURRENT SHORELINE FACILITIES	2-1
		2.4.1	Nippon Paper Industries USA Co., Ltd. (NPIUSA) (formerly Daishowa America, James River, Crown Zellerbach, and Washington Pulp and Paper)	2-1
		2.4.2	Merrill & Ring Lumber Company (Formerly Port Angeles Forest Products Inc.)	2-2
		2.4.3	Fibreboard Paper Products Corporation	2-2
		2.4.4	Port Operations	2-2
		2.4.5	City of Port Angeles Combined Sewer Overflows and Stormwater	2-2
		2.4.6	Hog Fuel Boilers and Wood Debris Burners	2-2
		2.4.7	Wood Debris Releases	2-3
	2.5		ENT FACILITIES AND NATIONAL POLLUTANT DISCHARGE NATION SYSTEM PERMIT HOLDERS	2-3
	2.6	LAND	OWNERSHIP AND IN-WATER AQUATIC LEASE AREAS	2-3
3.0	Sum	mary of	Existing Information	3-1
	3.1	PREVI	OUS INVESTIGATIONS	3-1
4.0	Rem	edial Inv	vestigation Approach and Data Quality Objectives	4-1
	4.1	REMEI	DIAL INVESTIGATION APPROACH	4-1
	4.2	CONC	EPTUAL SITE MODELS	4-1
	4.3	DATA	COLLECTION OBJECTIVES AND DESIGN RATIONALE	4-1
		4.3.1	Evaluate Benthic Conditions	4-2
		4.3.2	Evaluate Risk to Human Health	4-7
		4.3.3	Evaluate Risks to Ecological Receptors	4-9
		4.3.4	Evaluate Ongoing Sources of Hazardous Substances to Sediments	4-11
5.0	Feas	ibility S	tudy Approach	5-1
	5.1	DISPR	OPORTIONATE COST ANALYSIS	5-1
	5.2	DATA	COLLECTION OBJECTIVES AND DESIGN RATIONALE	5-2

	5.3	ADDITIONAL FS TREATABILITY TESTING5	j-3
6.0	Proje	ct Management and Schedule6	-1
	6.1	ROLES AND RESPONSIBILITIES6	
	6.2	DATA MANAGEMENT6	
	6.3	DELIVERABLES6	3-1
	6.4	SCHEDULE6)-2
7.0	Refer	rences7	-1
		List of Tables	
Table	1	Port Angeles Harbor Development History	
Table	2	Active Waterfront NPDES Permits within the RI/FS Study Area	
Table	3	Historical Surveys of Environmental Conditions in Port Angeles Harbo 2002–Present	or,
Table	4	Proposed Locations and Rationale for Full Suite Bioassays and Associate Chemical Analyses	ed
Table	5	Proposed SPI Stations	
Table	6	Proposed Bioaccumulation Stations	
		List of Figures	
Figure	: 1	Historical Waterfront Operations Map 1910–1929	
Figure	2	Historical Waterfront Operations Map 1930–1949	
Figure	3	Historical Waterfront Operations Map 1950–1964	
Figure	4	Current Facilities	
Figure	5	Leased Aquatic Parcels	
Figure	6	Shoreline Parcel Ownership	
Figure	· 7	EPA's (2006) Data Quality Objective Process	
Figure	8 :	Decision Tree for Benthic Conditions in Western Port Angeles Harbor	
Figure	9	Bioassay Sampling Locations	
Figure	10	Proposed SPI and Bioassay Station Locations	
Figure	11	Bioaccumulation Sampling Locations	

List of Abbreviations and Acronyms

Acronym/

Abbreviation Definition

Agreed Order Agreed Order No. DE 9781
BHC Hexachlorocyclobenzene

City City of Port Angeles

cm Centimeter

COC Chemical of concern

CSL Cleanup screening level

CSM Conceptual site model

CSO Combined sewer overflow

DCA Disproportionate cost analysis

DO Dissolved oxygen
DQO Data quality objective

E&E Ecology and Environment, Inc.

Ecology Washington State Department of Ecology
EIM Environmental Information Management

FS Feasibility Study

Harbor Port Angeles Harbor
HASP Health and Safety Plan

HQ Hazard quotient

Integral Consulting Inc.

MTCA Model Toxics Control Act

NOAEL No observable adverse effect level

NPDES National Pollutant Discharge Elimination System

OC Organic carbon

PCB Polychlorinated biphenyl

QAPP Quality Assurance Project Plan

RI Remedial Investigation

RI/FS Remedial Investigation/Feasibility Study

SAP Sampling and Analysis Plan

SMS Sediment Management Standards

SPI Sediment profile images

Acronym/

Abbreviation Definition

SPME Solid phase microextraction SQS Sediment Quality Standard

Strait Strait of Juan de Fuca

TEQ Toxic equivalency quotient

USEPA U.S. Environmental Protection Agency

WAC Washington Administrative Code

Work Plan Western Port Angeles Harbor Remedial Investigation/Feasibility Study Work

Plan

1.0 Introduction

This Western Port Angeles Harbor Remedial Investigation/Feasibility Study (RI/FS) Work Plan (Work Plan) has been prepared in accordance with Chapters 173-340 and 173-204 of the Washington Administrative Code (WAC). The Western Port Angeles Harbor Group¹ shall implement this Work Plan to satisfy requirements of Agreed Order No. DE 9781 (Agreed Order).

This Work Plan describes the tasks to be performed in the Western Port Angeles Harbor RI/FS, including identification of existing data gaps and data collection to complete the Final RI/FS report. Washington State Department of Ecology (Ecology) and the Western Port Angeles Harbor Group have the mutual objective of completing the remedial action called for under the Agreed Order by January 2015.

Page 1-1

¹ Consists of Port of Port Angeles (Port), Georgia-Pacific LLC, Nippon Paper Industries USA Co., Ltd. (NPIUSA), City of Port Angeles (City), and Merrill & Ring.

2.0 Site Description and History

2.1 PRE-INDUSTRIAL HARBOR CONDITIONS

Port Angeles Harbor (Harbor) lies in the shelter of Ediz Hook, located on the Washington shoreline of the Strait of Juan de Fuca (Strait). As summarized in *Cultural Resources Guidance for United States Coast Guard Group Port Angeles, Ediz Hook, Port Angeles, Clallam County, Washington* (Larsen 2006), the spit developed in part as a delta of the Elwha River, along with shoreline erosion of glacially derived sediments. The Harbor area enclosed by the spit is a sediment depositional area (NewFields 2012). Erosion of soils from shoreline bluffs was a significant sediment input to the Harbor prior to settlement and nearshore filling (Herrera 2011).

The Harbor naturally experiences periods of low dissolved oxygen (DO) in the water column, with periodic DO readings at levels less than 6 milligrams per liter (mg/L). The seasonal variations in DO within the Harbor mirror the seasonal variations in the Strait (FSM and Evans 2002).

2.2 WORK PLAN SCOPE

This Work Plan addresses sediments located below mean higher high water within the western Port Angeles Harbor study area, located west of the Rayonier Study Area and south of the Ediz Hook spit, except in areas where this tidal level is covered by riprap or bulkheads. In this case, the Work Plan addresses sediments below the toe of the riprap slope or bulkhead. These sediments have been impacted by a variety of historical operations including those described below. The scope of work is defined in Section 4.0.

2.3 HARBOR DEVELOPMENT TIMELINE

The Harbor's industrial development began with sawmills and fish packing operations in the late 1800s. Table 1 summarizes by year the various significant shoreline or nearshore operations, starting in 1911. Typical operations included saw mills, fish packing, bulk fuel facilities, pulp and paper mills, and other wood processing-related operations. Other uses included the U.S. Coast Guard Station, located at the tip of Ediz Hook, and marine shipping. Figures 1, 2, and 3 show changes to the historical waterfront operations over time. In general, waterfront industrial operations peaked in the 1950s and 1960s (Figure 3).

2.4 HISTORICAL AND CURRENT SHORELINE FACILITIES

As described in the Agreed Order, there have been several industrial facilities in the Harbor that have been associated with historical releases of hazardous substances and/or wood debris to sediments, based on the scale, nature of operations, and years of operation. Each of these facilities is briefly summarized below.

2.4.1 Nippon Paper Industries USA Co., Ltd. (NPIUSA) (formerly Daishowa America, James River, Crown Zellerbach, and Washington Pulp and Paper)

NPIUSA became the owner and operator of a paper mill located at 1805 Marine Drive at the base of Ediz Hook in 1988. NPIUSA's real property at this location includes a lagoon, which is connected by a channel to western Port Angeles Harbor. NPIUSA also leases aquatic lands

within western Port Angeles Harbor from the Washington State Department of Natural Resources for mill operations.

Prior owners of the paper mill, including Crown Zellerbach and James River Corporation of Nevada, owned or operated the facility from approximately 1928 through 1988 and also leased aquatic lands from the State of Washington to facilitate mill operations. From 1928 through the late 1960s, process effluents, wood fiber, and stormwater were discharged from the paper mill through multiple outfalls to the Harbor.

2.4.2 Merrill & Ring Lumber Company (Formerly Port Angeles Forest Products Inc.)

Merrill & Ring was the owner and operator of a lumber mill located at 1608 Marine Drive near the base of Ediz Hook from 1958 through 1988 on property leased from the Port. Merrill & Ring also owned and conducted operations on adjoining fee-owned property, formerly owned by Fibreboard, from 1972 through 1988. In addition, Merrill & Ring leased aquatic lands for its operations from the State of Washington. Historical records indicate stormwater outfalls were situated on the Merrill & Ring property adjacent to the Harbor.

2.4.3 Fibreboard Paper Products Corporation

Fibreboard and its predecessors were the operators of a paperboard plant located at or near 1313 Marine Drive from 1919 through 1970, which was sold in 1972. Fibreboard also operated in areas of the Harbor both contiguous with the Fibreboard plant site and along Ediz Hook leased from the State of Washington. Owens Corning acquired Fibreboard Corporation in 1997. Fibreboard discharged pulp mill wastes and stormwater directly into the Harbor via five outfalls.

2.4.4 Port Operations

The Port owns or formerly owned properties where Fibreboard Corporation and Merrill &Ring operated facilities. In addition, the Port owns and operates the Boat Haven marina. The Port also leases or has leased, and manages or has managed under a Port Management Agreement, state-owned aquatic lands in the Harbor to facilitate Port operations. The Port's lease agreements, and the terms of the Port Management Agreement, are documented in Washington State Department of Natural Resources Port Management Agreement No. 22-080013 and Lease Nos. HA-1878 and HA-2047.

2.4.5 City of Port Angeles Combined Sewer Overflows and Stormwater

The City, at times, has operated eleven combined sewer overflow (CSO) discharge points that discharged untreated wastewater and stormwater directly into the Harbor during periods of heavy rainfall. Through these CSO discharge points, the City conveyed hazardous substances into the Harbor. Four of these continue to operate.

Sampling conducted during stormwater permit applications in 1996, 2003, and 2010 detected metals and organic contaminants at levels greater than Sediment Management Standards (SMS) in some sediment results near some of the CSO discharge points.

2.4.6 Hog Fuel Boilers and Wood Debris Burners

Historically, a number of mills in the area, including but not limited to Crown Zellerbach and Fibreboard, operated hog fuel boilers that burned salt-laden wood as a portion of the fuel

source. Other mills, including earlier mills that predated the Merrill & Ring mill but were located on the same property, operated hog fuel boilers or wood debris burners, which also burned salt-laden wood as a portion of the fuel source.

2.4.7 Wood Debris Releases

Wood debris identified in the Harbor includes logs, large wood pieces, small wood pieces or chips, very fine wood particles and/or fibers, and pulp-like material. Historically, various mills and timber-related industries have operated along the shoreline of the Harbor. These facilities have at one time or another transported and stored logs, wood chips, and/or sawdust in nearshore areas or on barges in the Harbor. Releases of wood debris occurred during these operations. The western portion of the Harbor was historically utilized for extensive log rafting by a variety of entities, resulting in the release of wood debris in the rafting areas. Additionally, releases of wood debris resulted from the operation of log dumps by a variety of entities. Wood debris, in the form of very fine wood particles and/or fibers, was released to the Harbor in the process effluent from mills, including the Crown Zellerbach and Fibreboard mills, resulting in wood debris layers at the site.

2.5 CURRENT FACILITIES AND NATIONAL POLLUTANT DISCHARGE ELIMINATION SYSTEM PERMIT HOLDERS

A number of National Pollutant Discharge Elimination System (NPDES) permits are in effect within the RI/FS study area and are listed in Table 2. Figure 4 shows the locations of these facilities, which include several wood-related loading operations, boatyard-related operations, and municipal discharges. Unlike the majority of historical operations listed in Table 1, these current operations are regulated under the Clean Water Act, with monitoring for specific analytes required as per their permit (Table 2).

2.6 LAND OWNERSHIP AND IN-WATER AQUATIC LEASE AREAS

As shown on Figure 5, subtidal aquatic land is owned and managed either by Washington State Department of Natural Resources or by the Port under a Port Management Agreement. The majority of aquatic land under active leases in the Harbor is leased to the Port. Nippon Paper Industries USA Co., LLC (known as NPIUSA) also currently leases several aquatic parcels. The remaining aquatic parcels are relatively small and leased by a number of entities including the City and Foss Maritime. Active log rafting currently occurs at three locations in the western harbor on parcels leased by the Port.

Ownership of shoreline parcels is dominated by the Port, and the federal government (e.g., the U.S. Coast Guard Station; Figure 6).

3.0 Summary of Existing Information

3.1 PREVIOUS INVESTIGATIONS

A number of investigations of the Harbor sediments have occurred beginning in the early 1970s. The purpose of a RI/FS is to adequately characterize the current conditions of the site for the purpose of developing and evaluating cleanup action alternatives and to evaluate those alternatives to enable a cleanup action to be selected. For the purpose of the Agreed Order, data from 2002 to present will be used in the RI/FS to document current environmental conditions. Table 3 provides the surveys and the types of analyses conducted during this time period. These data are mapped and discussed in *Port Angeles Harbor Marine Environment Screening Level Human Health and Ecological Risk Assessment, Final Report* (Ecology 2012b), *Port Angeles Harbor Sediment Characterization Study Sediment Investigation Report, Port Angeles, Washington* (Ecology 2012a), and *Port Angeles Harbor Supplemental Data Evaluation to the Sediment Investigation Report, Port Angeles, Washington* (NewFields 2012).

4.0 Remedial Investigation Approach and Data Quality Objectives

4.1 REMEDIAL INVESTIGATION APPROACH

A Remedial Investigation (RI) will be prepared consistent with WAC Chapters 173-340 and 173-204 of WAC. As discussed in WAC 173-204-550, a RI is intended to collect, develop, and evaluate sufficient information regarding a site or sediment cleanup unit for Ecology to establish sediment cleanup standards and inform selection of a cleanup action. The RI will include the following:

- General site information
- Site conditions
- Distributions of sediment contamination
- Sediment transport mechanisms
- Confirmed and suspected contaminant sources
- Recontamination potential
- Natural resources and habitat
- Human health and ecological risk assessment
- Preliminary sediment cleanup levels
- Preliminary sediment management area (or cleanup unit) boundaries

As described further in Section 4.3, Data Quality Objectives 2 and 3, Ecology has already performed a human health and ecological risk assessment. These will be incorporated into the RI, and no additional risk assessment-related data collection is proposed. Ecology is developing preliminary sediment cleanup objectives for the Harbor; these will form the basis for the development of the Harbor sediment cleanup standards.

4.2 CONCEPTUAL SITE MODELS

Conceptual site models (CSMs) addressing contaminant sources, transport mechanisms, exposure pathways and receptors for human and ecological receptors in the Harbor are provided in Figures 3-3 and 4-1 of *Port Angeles Harbor Marine Environment Screening Level Human Health and Ecological Risk Assessment, Final Report* (Ecology 2012b). These CSMs were used by Ecology to develop human health and ecological screening level risk assessments. Informed by the previous Ecology work, the CSM for this RI/FS will be refined as part of the remedial investigation process.

4.3 DATA COLLECTION OBJECTIVES AND DESIGN RATIONALE

As shown in Table 3, Western Port Angeles Harbor has been sampled extensively over the past 10 years. The available data constitute the majority of the data needed to prepare the RI/FS. A final defined data collection effort is anticipated to fill remaining RI data gaps. This section identifies the specific remaining data gaps and defines the RI/FS activities that will be performed to address them.

A systematic planning process is a key step in developing successful sampling and analysis programs to ensure the appropriate sampling, analyses, and data evaluations are conducted to meet program objectives. U.S. Environmental Protection Agency's (USEPA's) *Guidance on Systematic Planning Using the Data Quality Objective Process* (USEPA 2006) is used herein to guide data collection to support development of the RI/FS. The Data Quality Objectives (DQO) process is a tool to determine the type, quantity, and quality of data. It is a seven-step process that establishes performance and acceptance criteria to ensure that data that are collected support the goals of the RI/FS. The DQO process is shown graphically in Figure 7.

The following four DQOs have been identified to complete the RI:

- DQO 1: Evaluate benthic conditions
- DQO 2: Evaluate risks to human health
- DQO 3: Evaluate risks to ecological receptors
- DQO 4: Evaluate ongoing sources of hazardous substances to sediments

4.3.1 Evaluate Benthic Conditions

The evaluation of benthic conditions encompasses the presence of chemicals of concern (COCs) in surface sediments and the potential for associated biological impacts, as well as the potential for wood debris to influence benthic habitat quality.

DQO 1: Evaluate Benthic Conditions

DQO Step	Description
STEP 1: State the problem	Benthic conditions are described in 2012 documents (Ecology 2012b, NewFields 2012), including areas with exceedances of Sediment Quality Standards (SQS) and cleanup screening levels (CSLs). As noted in these reports, performance of the echinoderm larval bioassay across the study area was highly inconsistent, with widespread failures including in areas with an absence of SMS chemical exceedances and wood debris, as well as in samples collected from reference areas. Improved laboratory resuspension methods using bivalve larvae were recently developed and accepted by Ecology and the Dredged Material Management Program (DMMP) during the Sediment Management Annual Review Meeting that address the potential for entrainment of larvae by flocculent particulate material in tested sediments (Kendall et al. 2012). This potential laboratory artifact may have resulted in false positive echinoderm test results in numerous samples collected from the Harbor, particularly at locations with wood debris where there is a greater potential for entrainment of larvae. However, there is currently no Ecology-accepted protocol for addressing entrainment using the echinoderm larval bioassay. Previously sampled stations with possible false positive echinoderm larval test results will be retested using the Ecology-accepted bivalve larvae resuspension method to provide more reliable confirmatory bioassay data for comparison with SMS biological criteria (SQS and CSLs) as described below.
	A number of samples collected in the inner harbor exceeded SQS or CSL chemical criteria for one or more chemicals. Under the SMS, these samples may undergo bioassay testing to determine whether those sediments are toxic and should be considered for remedy evaluation in the Feasibility Study (FS). If the bioassays pass under the SMS framework, then those areas do not require consideration in the FS to address SMS chemicals. Harbor sediments contain wood debris in many areas (Ecology 2012b, NewFields 2012, SAIC 1999). Wood debris may affect benthic habitat. Additional data, as described below, are needed to evaluate whether areas with
	wood debris should be considered in the FS.
STEP 2:	Principal Study Questions
Identify the goals of the	Are SMS benthic criteria exceeded in the study area?
study	What influence does wood debris have on benthic habitat?

DQO 1: Evaluate Benthic Conditions

DQO Step	Description
STEP 3:	Existing Field Data/Reports
Identify the information	Existing data are summarized in Table 3 of this Work Plan
inputs	New Data To Be Collected In The RI
	 Bivalve larval bioassays conducted using the Ecology-accepted resuspension modified-endpoint protocol at stations west of the Rayonier Study Area where the echinoderm larval bioassay previously exceeded SQS criteria (potentially false positive test results due to larval entrainment) during testing by Ecology and Environment, Inc. (E&E) in 2008 (Ecology 2012b)
	 Amphipod, larval, and polychaete bioassays at locations in Western Port Angeles Harbor where one or more SQS or CSL chemical values were exceeded; between some stations where SQS chemical values were exceeded; or in specific areas lacking bioassay data
	 Porewater ammonia, porewater sulfides, and conventional analyses (i.e., total organic carbon, total volatile solids, sediment grain size, and total solids) at all stations where bioassays are performed
	SMS chemical analyses at bioassay stations where sediment chemical data are not already available
	 Limited SMS chemical analyses at stations where some sediment chemical data are available such that data will be available for all SMS chemicals
	 Sediment profile images (SPI) and plan view images at a subset of the stations sampled by Science Applications International Corporation in 1998 (SAIC 1999), at all stations sampled for bioassays, and at representative locations to evaluate and delineate (to the extent practicable) wood debris deposits
	 Benthic community data (i.e., abundance of polychaetes, mollusks, and crustaceans) only if there are significant conflicting lines of evidence regarding benthic conditions among chemical, bioassay, and SPI data that need resolution for preparation of the FS (to be determined by Ecology after consultation with the Western Port Angeles Harbor Group following collection and analysis of other RI/FS data)

DQO 1: Evaluate Benthic Conditions

DQO Step	Description
STEP 4: Define the boundaries of the study	Geographic Area
	 The study area for full suite bioassays and associated chemistry is Western Port Angeles Harbor.
of the study	The study area for retesting the larval bioassay and performing the SPI survey is Western Port Angeles Harbor.
	Timeframe
	Historical data from 2002 to present.
	 Sampling to occur in June to optimize bioassay testing. This timing is necessary due to seasonal concerns about the availability of healthy spawning stock for the larval testing, along with safety considerations (i.e., avoiding inclement weather conditions during the winter).
	Benthic abundance analyses, if performed, would be a separate field event.
	Sample Type
	 Surficial sediment (i.e., top 10 cm) will be collected and analyzed for bioassays and associated chemical and conventional analyses.
	SPI and plan view images.
STEP 5: Develop the analytical approach	The analytic approach for assessing benthic conditions is provided as a flowchart in Figure 8 (benthic conditions). The proposed sediment chemical and bioassay data will provide comprehensive information on current sediment quality conditions at stations that previously were not tested with bioassays and at previously sampled stations where the echinoderm larval bioassay exceeded SQS criteria due to possible false positive results due to larval entrainment. The new bivalve larval resuspension test results will be used to reflect current sediment quality conditions for making remedial management decisions. All data will be obtained using Ecology-accepted methods and evaluated according to the SMS (i.e., SMS chemical data will be compared with SQS and CSL chemical criteria, and bioassays will be evaluated relative to SQS and CSL bioassay criteria). Porewater ammonia and sulfides will be compared with bioassay SQS and CSL failures to evaluate possible causes of toxicity. The chemical data will also support the evaluation of potential ongoing sources (DQO 4 [Evaluate Ongoing Sources of Hazardous Substances in Sediments]). SPI images will be evaluated for the following qualitative metrics: apparent redox potential discontinuity depth, infaunal successional stage, presence of benthic invertebrates, presence and amount of wood debris, and sediment grain size. Changes in these metrics from the SPI data collected in 1998 (SAIC 1999) will be used to evaluate the benthic habitat and potential for habitat recovery. These data will be used as lines-of-evidence to develop and evaluate remedial alternatives in the FS.

DQO 1: Evaluate Benthic Conditions

DQO Step	Description	
STEP 6: Specify performance or acceptance criteria	Performance or acceptance criteria will be described in the Sampling and Analysis Plan (SAP)/Quality Assurance Project Plan (QAPP) that will be prepared following this Work Plan. The following quality control considerations will be addressed: • Field quality control samples • Laboratory quality control • Data quality indicators for laboratory analyses (precision, accuracy,	
	representativeness, completeness, and comparability)	
STEP 7:	Full Suite Bioassays	
Develop the detailed plan for obtaining data	 Full suite bioassays (i.e., amphipod, larval, and polychaete), porewater ammonia and sulfides, black carbon, and conventional parameters will be performed at the 20 locations shown on Figure 9. The rationale for each station, as well as the SMS sediment chemical analyses associated with each location, is provided in Table 4. 	
	Larval Bioassay Retest	
	 The bivalve larval resuspension bioassay, porewater ammonia and sulfides, black carbon, and conventional parameters, will be performed at stations using the resuspension protocol for the larval bioassay. The stations are shown on Figure 9 and include: EH02A, FP01A, BA01A, IE03A, IE04A, IE06A, IE07A, IE09A, IE14A, IE15A, LA02A, IH02A, IH03A, IH06A, MA01A, MA02A, MA05A, MA06A, BL01A, BL03A, BL04A, BL06A, KP01A, KP02A, KP05A, KP06A, and CSO-006. 	
	Sediment Profile Imaging	
	 SPI with plan view photos will be performed at the stations shown on Figure 10 and listed in Table 5. SPI images will be evaluated for apparent redox potential discontinuity depth, infaunal successional stage, presence of benthic invertebrates, presence and amount of wood debris, and grain size. 	

4.3.2 Evaluate Risk to Human Health

Assessing risk to human health involves evaluation of data for various human exposure pathways. A screening level human health risk assessment has already been completed for the Harbor (Ecology 2012b). However, data describing background conditions are lacking.

DQO 2: Evaluate Risks to Human Health

DQO Step	Description
STEP 1: State the problem	A screening level human health assessment for the Harbor was performed by E&E (Ecology 2012b; refer to Section 3.0) to address potential risks to human health from exposure to bioaccumulative and SMS chemicals. Screening level risk assessments use default assumptions and provide conservative estimates of risk.
	Potential exposures to chemicals in sediment, fish, and shellfish tissue were evaluated for subsistence fishers, recreational fishers, residential users, and recreational users. Ecology's threshold of 1 in 100,000 (1 x 10 ⁻⁵) potential excess cancer risks for multiple hazardous substances or pathways was exceeded for the subsistence and recreational fisher receptors. Inorganic arsenic, dioxin/furan toxic equivalency quotient (TEQ), PCBs, alphahexachlorocyclobenzene (BHC), and carcinogenic polycyclic aromatic hydrocarbons (cPAHs) accounted for 58 percent, 23 percent, 11 percent, 4 percent, and 3 percent respectively, of the subsistence fisher excess cancer risk (Figure 3-5 of Ecology 2012b), although alpha-BHC risk was based on elevated and variable detection limits. The extent to which alternative cleanup remedies address unacceptable risks to human health and/or achieve background concentrations will be used as lines-of-evidence in the evaluation of remedial alternatives in the FS.
STEP 2:	Principal Study Questions
Identify the goals of the study	 Are unacceptable risks to human health from bioaccumulative and SMS chemicals present in Western Port Angeles Harbor?
Study	Do the risks differ from background?

DQO 2: Evaluate Risks to Human Health

Description
Existing Field Data/Reports
 Existing investigations are summarized in Table 3 of this Work Plan, including the screening level human health risk assessment (Ecology 2012b).
 Preliminary sediment cleanup objectives for the Harbor are under development by Ecology.
New Data Needed for the RI/FS
Background values.
• Under the current SMS regulations and SMS rule revisions effective on September 1, 2013, evaluation of remedial alternatives in the FS considers background concentrations of chemicals that may pose human health risks subject to the disproportionate cost analysis (DCA) and other elements of the FS evaluation to ensure potential remedies are practicable. Regional background concentrations represent local concentrations influenced by broadly distributed non-point sources in the region such as atmospheric deposition or storm water, but that are not attributable to a specific source or release. Ecology intends to develop regional background concentrations for specific chemicals within specific geographic areas. Ecology will determine the appropriate sampling design, statistical analyses, and analytical methods. Ecology will collect and analyze these samples, perform the statistical analyses, and provide final results.
 However, in the event that Ecology's derivation of Harbor regional background values will not be completed in time to meet the Agreed Order schedule, the RI/FS will use the following approach:
 If Ecology indicates to the Western Port Angeles Harbor Group by June 30, 2013 that it will provide regional background levels for comparative purposes to the Harbor prior to November 1, 2013, these regional background levels will be used in the RI/FS. If Ecology does not develop definitive plans by June 30, 2013 to provide Port Angeles-specific regional background levels prior to November 1, 2013, the Western Port Angeles Harbor Group and Ecology will work cooperatively on this issue between July and November 2013 for these numbers to be input into the RI/FS process.

DQO 2: Evaluate Risks to Human Health

DQO Step	Description
STEP 4: Define the boundaries of the study	 Geographic Area The study area for the assessment of unacceptable risks to human health due to bioaccumulative and SMS chemicals is Western Port Angeles Harbor. Timeframe Historical data from 2002 to present. Sample Type Regional background sediment concentrations to be determined by Ecology's sampling design. No new data will be collected by the Western Port Angeles Harbor Group to address this DQO.
STEP 5: Develop the analytical approach	The screening level human health risk assessment will be used along with background information as lines-of-evidence in the evaluation of remedial alternatives in the FS.
STEP 6: Specify performance or acceptance criteria	Regional background sediment concentrations to be determined by Ecology's sampling design. No additional new data will be collected by the Western Port Angeles Harbor Group to address this DQO because adequate data exist to evaluate the potential for unacceptable human health risks.
STEP 7: Develop the detailed plan for obtaining data	No new data will be collected by the Western Port Angeles Harbor Group to address this DQO. Adequate data exist to evaluate the potential for unacceptable human health risks

4.3.3 Evaluate Risks to Ecological Receptors

Assessing risk to ecological receptors involves evaluation of data for various receptors and pathways. A screening level ecological risk assessment has already been completed for the Harbor (Ecology 2012b).

DQO 3: Evaluate Risks to Ecological Receptors

DQO Step	Description
STEP 1: State the problem	A screening level ecological risk assessment for the Harbor was performed (Ecology 2012b; refer to Section 4) to address potential risks from exposure to bioaccumulative and SMS chemicals. Screening level risk assessments use default assumptions and provide conservative estimates of risk.
	Risks to the following receptor groups were evaluated: marine plants and macroalgae, benthic invertebrates, fish, and wildlife. The following conclusions were developed:
	 Marine plants and macroalgae. The presence of wood debris in some nearshore areas may have compromised the ability of the Harbor to support marine plants and macroalgae.
	Benthic invertebrates. Refer to DQO 1.
	 Fish. The risk assessment considered 10 chemicals found in fish tissue. Arsenic in rock sole was the only chemical to exceed a tissue residue risk-based concentration. Ecology concluded "fish in Port Angeles Harbor are unlikely to be adversely affected by current levels of most contaminants, except perhaps by arsenic."
	 Wildlife. Six wildlife species were evaluated: brant, double-crested cormorant, greater scaup, harbor seal, raccoon, and bald eagle. No unacceptable risks were found for brant, bald eagle, double-crested cormorant, and the greater scaup. For the raccoon, a hazard quotient (HQ) of 1 based on the no observable adverse effect level (NOAEL) was exceeded for arsenic, while the HQ lowest observed adverse effect level (LOAEL) was not exceeded; an HQ-NOAEL greater than 1.0 "doesn't necessarily indicate adverse effect." For the harbor seal, an HQ-NOAEL greater than 1.0 was observed but was based on an elevated detection limits. Ecology concluded "Overall, it seems that no chemicals pose an actual risk to harbor seals foraging in Port Angeles Harbor." Overall, the study concluded that wood debris (refer to DQO 1) appeared to be the most significant stressor to ecological receptors in the Harbor.
STEP 2:	Principal Study Question
Identify the goals of the study	Are unacceptable risks to ecological receptors present in Western Port Angeles Harbor?
STEP 3: Identify the information inputs	 Existing Field Data/Reports Existing data are summarized in Table 3 this Work Plan, including the screening level ecological risk assessment prepared by E&E (Ecology 2012b). Preliminary screening levels for the Harbor are under development by Ecology. New Data To Be Collected In The RI
	 No new data will be collected by the Western Port Angeles Harbor Group to address this DQO.

DQO 3: Evaluate Risks to Ecological Receptors

DQO Step	Description
STEP 4: Define the boundaries of the study	The study area for the assessment of unacceptable risks to ecological receptors is Western Port Angeles Harbor. Timeframe Historical data from 2002 to present. Sample Type No new data will be collected by the Western Port Angeles Harbor Group to address this DQO.
STEP 5: Develop the analytical approach	Based on results of the ecological risk assessment, lines-of-evidence related to ecological risk that will be evaluated in the FS will be limited to those described in DQO 1.
STEP 6: Specify performance or acceptance criteria	New data collected by the Western Port Angeles Harbor Group as part of DQO 1 will be used to address DQO 3.
STEP 7: Develop the detailed plan for obtaining data	New data collected by the Western Port Angeles Harbor Group as part of DQO 1 will be used to address DQO 3.

4.3.4 Evaluate Ongoing Sources of Hazardous Substances to Sediments

A key objective of the RI/FS is to identify ongoing sources that have the potential to result in sediment recontamination at levels greater than prospective sediment cleanup standards. Source control assessments to be performed in the RI/FS will involve evaluation of surface sediment quality between mean higher high water and the deep subtidal zone in the Western Port Angeles Harbor study area, except in areas where this tidal level is covered by riprap or bulkheads, to identify areas that may be influenced by ongoing sources of hazardous substances. Consistent with the SMS requirements, as revised, Ecology will use this information along with its Water Quality Program and Model Toxics Control Act (MTCA) upland cleanup authorities to ensure the long-term success of the sediment cleanup efforts. Adequate source controls to prevent recontamination must be in place prior to selection and implementation of a final sediment remedial action, which is necessary to ensure that recontamination of remediated sediments, does not occur and natural recovery of the remaining sediments continues.

The Western Port Angeles Harbor Group will evaluate spatial gradients of COCs in surface sediments. This evaluation will focus on areas that exceed concentration thresholds based on sediment cleanup standards and remediation levels as approved by Ecology. Areas where surface sediments contain elevated COC concentrations may indicate an ongoing source. For

these areas, potential sources (e.g., upland activities, overwater operations, upland soil/bank erosion, spills, stormwater, creeks, and NPDES permitted outfalls) to those areas will be identified. Aerial deposition from global sources of persistent bioaccumulative compounds such as dioxins/furans will also be considered.

If the source evaluation suggests the presence of one or more active sources, Ecology will use state regulatory authorities (outside of the RI/FS Agreed Order) to follow up with the appropriate parties to control those sources. Ecology and the Western Port Angeles Harbor Group will work cooperatively to coordinate the timing of source control actions and sediment remedial actions to ensure sources are adequately controlled before sediment remediation occurs.

DQO 4: Evaluate Ongoing Sources of Hazardous Substances to Sediments

DQO Step	Description	
STEP 1: State the problem	The Harbor sediments have received hazardous substance releases from a variety of sources since commercial/industrial operations began, including upland, in-water, and over-water operations; spills; leaks; discharge of stormwater, sewage, and wastewater; nearshore burning; and direct discharge. Historical releases were of greater magnitude than ongoing sources, as evidenced by the higher subsurface chemical concentrations in many areas of the Harbor (refer to Figures 5.4-1 and 5.4-2 of Ecology 2012b). The RI/FS will identify ongoing sources that have the potential to result in sediment recontamination.	
STEP 2:	Principal Study Question:	
Identify the goals of the study	 Would ongoing sources of hazardous substances pose a recontamination risk to post-remedial sediments in Western Port Angeles Harbor? 	
STEP 3:	Existing Field Data/Reports	
Identify the information	 Existing investigations are listed in Table 3 of this Work Plan. 	
inputs	 Additional data to be considered include available water quality information for stormwater and creek discharges. 	
	 Bank conditions (presence/absence of riprap, exposed soils, intertidal, etc.) and available bank soil chemical information will be considered. 	
	 Nature of nearshore and overwater operations—loading/unloading, materials handled, release potential, etc. 	
	Atmospheric deposition studies for persistent bioaccumulatives.	
	New Data To Be Collected In The RI	
	Surface sediment chemical data collected as part of the DQO 1.	
	 Puget Sound Ecosystem Monitoring Program surface sediment chemical data collected from Western Port Angeles Harbor may also be considered, if available as a final, validated data package by November 2013. 	

DQO 4: Evaluate Ongoing Sources of Hazardous Substances to Sediments

DQO Step	Description	
STEP 4:	Geographic Area	
Define the boundaries of the study	 The source evaluation process will encompass surface sediments within Western Port Angeles Harbor—if surface sediments exceed sediment cleanup standards or remediation levels developed in the RI/FS process, pathways to and adjacent to that area will be considered. 	
	 Pathways to be considered include upland activities, nearshore bank soil erosion, direct discharges from overwater operations, spills, stormwater, creeks, and NPDES-permitted outfalls. 	
	Timeframe	
	 Surface sediment chemical data from 2002 to present to identify potential source areas. Other data may be used to evaluate changes in sediment chemical concentrations over time. 	
	Sample Type	
	 Existing surface sediments, soil, groundwater (if non-aqueous phase liquid present in nearshore areas), and water quality data. 	

DQO 4: Evaluate Ongoing Sources of Hazardous Substances to Sediments

DQO Step	Description		
STEP 5: Develop the analytical approach	 Surface sediment areas where chemical concentrations exceed thresholds developed for sediment cleanup standards or remediation levels will be delineated. These will be considered source evaluation areas of concern. 		
	 If subsurface data are available in or near a source evaluation area, those data will be reviewed to determine if there is a trend of decreasing concentrations of the COC in newer sediment; such a trend would indicate a historical rather than an ongoing source. 		
	 Potential ongoing sources and pathways to and immediately adjacent to source evaluation areas of concern will be identified using the following lines of evidence: 		
	 Nature of nearshore operation and potential for COCs to be released to the source area of concern. 		
	 The COCs present in source area of concern sediments compared with potential nearby sources. 		
	 Water quality data, if available, for stormwater and creek discharges to the source area of concern. 		
	 If exposed shoreline soils are present and erodible, available soil chemical concentration data will be considered. If no data are available, fill history may be considered. 		
	 If subsurface sediment data are available in or near a source evaluation area, those data will be reviewed to determine if there is a trend of decreasing chemical concentrations in newer sediment; such a trend would indicate a historical rather than an ongoing source. 		
	 If non-aqueous phase liquid (NAPL) is present in nearshore area(s), groundwater quality may be considered. 		
	For each source evaluation area of concern, potential sources and pathways will be classified either as a potential concern and flagged for follow-up by Ecology, or as unlikely to pose a recontamination risk. Simplified fate and transport modeling may be warranted to improve the understanding of recontamination risk. If insufficient data are available to make a recommendation, the pathway will be considered a data gap and flagged for follow-up by Ecology.		
STEP 6: Specify performance or acceptance criteria	For new data collected, refer to DQO 1. For other media (stormwater, water quality, soils, atmospheric deposition) not sampled as part of this Work Plan, professional judgment will be used. Preference will be given to peer-reviewed studies and validated data.		

DQO 4: Evaluate Ongoing Sources of Hazardous Substances to Sediments

DQO Step	Description
STEP 7: Develop the detailed plan for obtaining data	Refer to DQO 1 for collection of new sediment data. Data from other media will be compiled from available sources, including peer-reviewed literature, available upland reports, and Ecology's Water Quality program.

5.0 Feasibility Study Approach

Consistent with SMS requirements described in WAC 173-204, as amended and with requirements of WAC 173-340, an FS will be prepared including collection, development, and evaluation of information to enable consideration of sediment cleanup alternatives and selection of a site-specific sediment cleanup standard to inform the Cleanup Action Plan. The FS will include an evaluation of alternative cleanup actions that protect human health and the environment by eliminating, reducing, or otherwise controlling risks posed through each exposure pathway and migration route of concern identified in the RI. The number and types of alternatives to be evaluated will take into account the characteristics and complexity of Western Port Angeles Harbor.

The cleanup alternatives may include establishment of sediment cleanup units, as defined in WAC 173-204, as amended, with cleanup alternatives developed based on site physical characteristics and complexity, and in consideration of cost, technical feasibility, and net environmental impact. The FS will also include a MTCA DCA.

The FS will consider multiple lines of evidence, described further below, which will include:

- Distribution of bioassay test failures and related chemical concentrations and wood debris
- Distribution of bioaccumulative compounds in sediment, including organic carbon and/or black carbon normalized concentrations, and comparison of regional background concentrations with those distributions
- Bioaccumulation data for dioxin/furan and PCB congeners in parallel with porewater testing data as measured by solid phase microextraction (SPME) across a gradient of PCB and dioxin/furan concentrations to identify areas where sediments may be relatively more or less likely to result in bioaccumulation
- Multiple measures of benthic habitat derived from SPI images and comparison of those images to images taken in 1998 (SAIC 1999)

Additionally, treatability testing with granulated activated carbon will be performed at two locations to measure the effect of activated carbon addition on porewater concentrations of PCB and dioxin/furan congeners and the bioaccumulation of these chemicals by test organisms.

Overall, these analyses and weight of evidence approach are performed to facilitate prioritization of areas for remedial actions, and/or consideration of remedial technologies.

5.1 DISPROPORTIONATE COST ANALYSIS

The MTCA DCA described in WAC 173-340-360(3)(e) will be used in the FS to evaluate which of the alternatives evaluated are protective to the maximum extent practicable. This analysis will involve comparing the costs and benefits of alternatives whose incremental costs are not disproportionate to the incremental benefits. The evaluation criteria for the DCA are specified in WAC 173-340-360(3)(f), and include protectiveness, permanence, cost, long-term effectiveness, management of short-term risks, implementability, and consideration of public concerns.

5.2 DATA COLLECTION OBJECTIVES AND DESIGN RATIONALE

Similar to the RI data gaps discussed in Section 4.0, the extensive data collected over the last 10 years constitute the data necessary to complete the FS. However, a focused data collection effort is proposed to provide additional lines of evidence to develop and evaluate remedial alternatives, and is described in this section following the DQO process described in Section 4.2. These new data, in combination with existing data, are sufficient to complete the FS.

One DQO has been identified to supplement the FS approach for Western Port Angeles Harbor:

 DQO 5: Prioritization of Sediment Areas to Address Potential Bioaccumulation Exposures

DQO 5: Prioritization of Sediment Areas to Address Potential Bioaccumulation Exposures

DQO Step	Description		
STEP 1: State the problem	As discussed in DQO 2, the extent to which alternative cleanup remedies address unacceptable risks to human health and/or achieve background concentrations will be used as lines-of-evidence in the evaluation of remedial alternatives in the FS. Information on the bioavailability of COCs that drive risk to human health will help focus the FS on high priority areas and contribute to the lines-of-evidence evaluation.		
STEP 2:	Principal Study Questions		
Identify the goals of the study	 Are there sediment areas of Western Port Angeles Harbor exceeding background levels that are associated with relatively higher potential for bioaccumulation to occur? 		
STEP 3:	Existing Field Data/Reports		
Identify the information inputs	 Existing data on dry weight and organic carbon (OC) normalized sediment PCB and dioxin/furan TEQ concentrations, along with tissue concentrations, are summarized in the aforementioned reports (Ecology 2012b, NewFields 2012). 		
	New Data To Be Collected In The RI		
	 Additional data will be collected to further inform the weight-of-evidence FS evaluation approach, including: 		
	 Black carbon (additionally, black carbon will be collected at all bioassay stations discussed in DQO 1). 		
	 Tissue concentrations of PCB and dioxin congeners derived via laboratory bioaccumulation testing. 		
	 PCB and dioxin/furan congener sediment data. 		
	 Sediment grain size, total organic carbon, total solids, and total volatile solids. 		
	 Porewater concentrations of PCB and dioxin congeners derived via SPME. 		

DQO 5: Prioritization of Sediment Areas to Address Potential Bioaccumulation Exposures

DQO Step	Description	
STEP 4: Define the boundaries	Geographic Area The study area for the assessment of unacceptable risks to human health due to bioaccumulative chemicals is Western Port Angeles Harbor.	
of the study	Timeframe • Historical data from 2002 to present.	
	Sampling to occur in June concurrent with bioassay testing.	
	Sample Type	
	 Surficial sediment (i.e., top 10 cm) will be collected and analyzed for sequestering agents (e.g., black carbon), bioaccumulation, and porewater analyses via SPME. 	
STEP 5: Develop the analytical approach	Dry weight and OC-normalized sediment concentrations of PCBs and dioxins/furans, black carbon concentrations, tissue concentrations of PCBs and dioxins/furans derived through laboratory bioaccumulation testing, and porewater concentrations of PCBs and dioxin/furans derived via SPME devices, along with comparisons of existing Western Port Angeles Harbor and background tissue data (Ecology 2012a), will be used as lines-of-evidence in the evaluation of remedial alternatives in the FS.	
STEP 6: Specify performance or	Performance or acceptance criteria will be described in the SAP/QAPP that will be prepared following this Work Plan. The following quality control considerations will be addressed: • Field quality control samples.	
acceptance	Laboratory quality control.	
criteria	Data quality indicators for laboratory analyses (precision, accuracy, representativeness, completeness, and comparability).	
STEP 7: Develop the detailed plan for obtaining data	Develop the detailed plan for obtaining analysis via SPME will be performed at the 15 locations shown on Figure 2 spanning the range of OC-normalized PCB and dioxin/furan concentrations western Port Angeles Harbor. Table 6 identifies the bioaccumulation testi	

5.3 ADDITIONAL FS TREATABILITY TESTING

Concurrent with the bioaccumulation testing, surface sediment collected from two locations with relatively higher sediment PCB and dioxin/furan concentrations (and with different dioxin/furan congener profiles) will also be used for bench-scale testing of in-situ treatment using activated carbon. The two treatability testing locations are depicted on Figure 11. Each sample will be mixed with activated carbon, and submitted for black carbon analysis, bioaccumulation testing, and porewater sampling and analysis via SPME using the same procedures summarized above. The results of the treatability testing will be incorporated into the FS as appropriate.

6.0 Project Management and Schedule

6.1 ROLES AND RESPONSIBILITIES

Allison Geiselbrecht, Floyd|Snider, will serve as overall Project Coordinator for the RI/FS. As such, she will be the primary contact for routine Ecology communications and required Ecology reporting, including quarterly progress reports, schedule updates, and other project management tasks. Additionally, Floyd|Snider will be the lead author of the RI/FS, with input and support from Integral Consulting Inc. (Integral), Exponent, Inc., and Anchor QEA.

Integral, with Betsy Day as primary Integral contact, will lead the field collection efforts described in DQOs 1 through 5. Integral will be the primary author of the RI/FS SAP, as well as the associated QAPP and Health and Safety Plan (HASP), and the RI/FS Supplemental Data Report (both described below). Integral will staff the field collection effort and perform or coordinate data validation.

6.2 DATA MANAGEMENT

Data collected for this project will be validated and managed consistent with the provision in the QAPP, which is an associated document to the SAP described in Section 6.3.

All data collected as part of this project will be submitted to Ecology in a format suitable for upload into Ecology's Environmental Information Management (EIM) database. An official project database will be maintained throughout the duration of this project, which will form the basis of RI/FS analyses, including generation of tables and graphics.

6.3 DELIVERABLES

The following deliverables will be prepared:

- Draft RI/FS SAP. Includes procedures for quality assurance and quality control (in the form of a QAPP), to collect data needed as described in Sections 4.0 and 5.0 above. The SAP will meet the requirements of WAC 173-340-350(7)(c)(iv) and WAC 173-340-820. The SAP will include as an attachment a draft HASP meeting the requirements of WAC 173-340-350(7)(c)(iv) and WAC 173-340-810. The SAP will also include a plan for addressing cultural resources, including an inadvertent discovery plan. The SAP will also include a list of applicable permits and applicable or relevant and appropriate requirements. Ecology will review the SAP. If requested by Ecology, comments submitted by Ecology will be incorporated into a revised document, which will be issued as the Final RI/FS SAP.
- Data collection must occur in the late Spring and is scheduled to begin in June 2013.
- RI/FS Supplemental Data Report (Data Report). This Data Report will accompany the EIM data submittal. The Data Report will contain a brief synopsis of deviations from the SAP, and data validation reports. New data will be tabulated and provided in written form and an electronic format capable of being transferred into Ecology's EIM data management system (as provided in WAC 173-340-840(5)). The requirement for electronic submittal shall be complete when Ecology confirms all data are properly submitted into EIM. Ecology's comments on the Supplemental Data Report, if provided, will be incorporated into the RI/FS (below).

- Agency Review Draft Remedial Investigation/Feasibility Study (Agency Review RI/FS). The Agency Review RI/FS will integrate available data from prior studies in the Harbor and additional data collected as per the SAP following the DQO process in this Work Plan. The RI/FS shall define the nature and extent of contamination pursuant to WAC 173-340-350 for the purpose of developing and evaluating cleanup actions for the site. In evaluation of cleanup action alternatives, the RI/FS will follow the requirements of WAC 173-340-350 through 370.
- Public Review Draft RI/FS. The Agency Review Draft RI/FS, described above, shall be revised to address Ecology's comments. The revised document will be submitted to Ecology for use in the public review process.
- Final RI/FS. After receipt of public comments, the Public Review Draft RI/FS will be revised to generate a Final RI/FS document.

6.4 SCHEDULE

Draft Deliverable/Action ¹	Schedule ²	Anticipated Calendar Date Schedule ³
Prepare and submit draft SAP/QAPP/HASP including a list of appropriate permits and applicable or relevant and appropriate requirements ⁴	Submit on the day the Agreed Order becomes effective.	May 2013
Ecology reviews SAP/QAPP/HASP	Ecology will endeavor to review and approve within 20 days after Agreed Order effective date.	May 2013
Fieldwork	Begin in June 2013.	June/July 2013
Ecology reviews validated data and approves for use in RI/FS	Ecology will endeavor to review and approve data for use in RI/FS within 30 days of receipt of final data validation package.	September 2013
Prepare the Draft RI/FS Supplemental Data Report	Submit 75 days after receipt of final data validation package.	October 2013
EIM data submittal	Submit 75 days after receipt of final data validation package.	October 2013
Ecology reviews RI/FS Supplemental Data Report	Ecology comments will be incorporated into RI/FS. Ecology will endeavor to review and comment on the RI/FS Supplemental Data Report within 30 days of receipt.	November 2013
Agency Review Draft RI/FS Report	Submit 180 days following receipt of final data validation package or 150 days following Ecology approval of data for use in the RI/FS (whichever is later).	January 2014
Ecology reviews Agency Review Draft RI/FS Report	Ecology will endeavor to review and comment within 60 days of receipt.	April 2014

Draft Deliverable/Action ¹	Schedule ²	Anticipated Calendar Date Schedule ³
Public Review Draft RI/FS Report	Submit 90 days following receipt of Ecology's final comments on Agency Review Draft RI/FS Report.	June 2014
Ecology reviews Public Review Draft RI/FS Report	Ecology will endeavor to review and approve within 30 days of receipt.	July 2014
Ecology anticipated public comment period on Public Review Draft RI/FS (estimated 30 days)		August/September 2014
Ecology reviews comments and decision on any revisions necessary to the Public Review Draft RI/FS Report	Ecology will endeavor to review comments and provide revisions within 30 days of receipt of final public comments.	October 2014
Draft Final RI/FS Report ⁵	Within 60 days of receipt of revision deemed necessary by Ecology on the Public Review Draft RI/FS.	December 2014
Ecology reviews and approves the Final RI/FS Report	Ecology will endeavor to provide approval within 14 days of receipt of draft Final RI/FS Report.	December 2014
Agreed Order Quarterly Reports	Submit first report beginning 90 days following the Agreed Order effective date and continue reporting through Agreed Order.	Quarterly beginning July 2013 until end of Agreed Order.

Notes:

- 1 Following the submittal of each deliverable, with the exception of quarterly reports and EIM submittals, the WPAH Group and Ecology will endeavor to meet within 14 days to discuss the contents of the deliverable. Following Ecology's submittal of comments or revisions necessary on any deliverable, the WPAH Group and Ecology will endeavor to meet within 14 days to discuss the comments or revisions.
- 2 Ecology review periods are presented as goals. Ecology will endeavor to make these review periods to achieve the overall goal of completing the Final RI/FS Report by the end of 2014. All days are calendar days, not business days.
- 3 The anticipated calendar dates shown are subject to change based on the actual supplemental data collection timeframe. Unanticipated factors may result in modified dates and will be mutually agreed upon by Ecology and the WPAH Group, and documented in writing.
- 4 Draft RI/FS SAP/QAPP will be provided during the Agreed Order public review period, prior to execution of the Agreed Order, to accelerate Ecology's review and approval process.
- 5 As established during the pre-Agreed Order process, the WPAH Group will work closely with Ecology during the comment period to resolve issues and streamline report production. This may result in the submittal of draft comments and responses and meetings between the WPAH Group and Ecology.

Abbreviations:

Ecology	Washington State Department of Ecology		
EIM	Environmental Information Management		
HASP	Health and Safety Plan		
QAPP	Quality Assurance Project Plan		

RI/FS Remedial Investigation/Feasibility Study

SAP Sampling and Analysis Plan WPAH Western Port Angeles Harbor

7.0 References

- Anchor QEA (Anchor). 2008. *Environmental Sampling Report*. Prepared for Nippon Paper Industries USA.
- Ecology and Environment, Inc. (E&E). 2008. Port Angeles Harbor Final Summary of Existing Information and Identification of Data Gaps Report. Prepared for Washington State Department of Ecology. April.
- Environmental Data Resources, Inc. (EDR). 2012. *Certified Sanborn Map Report, Inquiry Number:* 3445864.1. Prepared for Port of Port Angeles. 2 November.
- Exponent, Inc. (Exponent). 2008. Environmental Baseline Investigation, DNR Lease 22-077766:

 Nippon Paper Industries Co., Ltd. Port Angeles, Washington. Prepared by Exponent, Inc., Bellevue, Washington.
- Floyd Snider McCarthy and Evans-Hamilton Inc (FSM and Evans). 2002. *Port Angeles Harbor Delisting Request*. Prepared for Washington State Department of Ecology, Water Quality, and Port Angeles Harbor Users Group. August.
- Floyd|Snider. 2012. Marine Trades Area Site Port Angeles, Washington Remedial Investigation/Feasibility Study, Agency Review Draft. May.
- Foster Wheeler Environmental Corporation (Foster Wheeler). 1997. Current Situation/Site Conceptual Site Model Report, Rayonier Port Angeles Mill Site.
- GeoSea Consulting Ltd. (GeoSea). 2009. *A Sediment Trend Analysis (STA) of Port Angeles Harbor*. Prepared for Washington State Department of Ecology. February.
- Herrera Environmental Consultants, Inc. (Herrera). 2011. *Geomorphic Report, Port Angeles Harbor*. Prepared for Ecology and Environment. February.
- HistoryLink. 2013. "Port Angeles Thumbnail History." http://www.historylink.org/index.cfm ?DisplayPage=output.cfm&File_Id=8210. Last accessed January 8, 2013.
- Interstate Technology and Regulatory Council (ITRC). 2011. *Incorporating Bioavailability Considerations into the Evaluation of Contaminated Sediment Sites*. Prepared by the Contaminated Sediments Team. February.
- Kendall, David, Russ McMillan, Bill Gardiner, Brian Hester, and Jack D. Word. 2012. *Bioassay Endpoint Refinements: Bivalve Larval and Neanthes Growth Bioassays*. Clarification paper at the May 2012 Sediment Management Annual Review Meeting, Seattle, Washington. Prepared by U.S. Army Corps of Engineers, Washington State Department of Ecology, and NewFields, LLC. 28 August.
- Larson Anthropological Archaeological Services Limited (Larson). 2006. *Cultural Resources Guidance for United States Coast Guard Group Port Angeles, Ediz Hook, Port Angeles, Clallam County, Washington.* Prepared for U.S. Coast Guard. 31 October.

- Malcolm Pirnie. 2007. Phase 2 Addendum Remedial Investigation for the Marine Environment Near the Former Rayonier Mill Site, Agency Review Draft, Port Angeles, Washington. Prepared for Rayonier. February.
- NewFields. 2012. Port Angeles Harbor Supplemental Data Evaluation to the Sediment Investigation Report, Port Angeles, Washington. Prepared for Washington State Department of Ecology. December.
- Ollikainen, Rob. 2011. "Peninsula-based timber company Merrill & Ring to celebrate 125 years." Peninsula Daily News. 24 September. http://www.peninsuladailynews.com/article/20110925/NEWS/309259983/peninsula-based-timber-company-merrill-ring-to-celebrate-125-years. Last accessed January 8, 2013.
- Science Applications International Corporation (SAIC). 1999. Port Angeles Harbor Wood Waste Study, Port Angeles, Washington, Final. Prepared for Washington State Department of Ecology, Olympia, Washington. Science Applications International Corporation, Bothell, WA. 5 February.
- Shannon & Wilson. 1993. Historical Environmental Summary Report, Port of Port Angeles Marine Terminal Log Yard, Port Angeles, Washington. January.
- Washington State Department of Ecology (Ecology). 1973. Memorandum from Scott Jeane, Ecology, to Gene Asselstine, Ron Pine, and Harry Tracy re: Investigation of Reported Marine Invertebrate Kill at Old Fiberboard Dock, Port Angeles, Washington. 7 February.
- ———. 2012a. Port Angeles Harbor Sediment Characterization Study Sediment Investigation Report, Port Angeles, Washington. December.
- ——. 2012b. Port Angeles Harbor Marine Environment Screening Level Human Health and Ecological Risk Assessment, Final Report. Prepared for Washington Department of Ecology. Contract No. C0700036.
- U.S. Environmental Protection Agency (USEPA). 2006. Guidance on Systematic Planning Using the Data Quality Objective Process. USEPA QA/G-4. EPA/240/B06/001.
- ——. 2012. Guidelines for Using Passive Samplers to Monitor Organic Contaminants at Superfund Sediment Sites. OSWER Directive 9200.1-110FS. December.

Western Port Angeles Harbor

Remedial Investigation/ Feasibility Study Work Plan

Tables

Table 1 Port Angeles Harbor Development History

Year	Facility/Event	Reference
1911	The Geist Thompson Co. Shingle, Saw, and Planning Mill	1911 Certified Sanborn Map (EDR 2012)
1914	Puget Sound Mill & Timber Co. Saw, Shingle, and Planing Mills (Big Mill)	1917 Certified Sanborn Map (EDR 2012)
1917	Anacortes Fish Packing Co. Cannery	1917 Certified Sanborn Map (EDR 2012)
1917	Standard Oil Co.	1917 Certified Sanborn Map (EDR 2012)
1917	The Geist Thompson Co. Shingle, Saw, and Planning Mill now Washington Mills Co. Abandoned Shingle Mill	1917 Certified Sanborn Map (EDR 2012)
1917	People's Wharf Company	1917 Certified Sanborn Map (EDR 2012)
1918	The Paraffine Companies Inc. Crescent Boxboard Co. Paper & Cardboard Mill	1924 Certified Sanborn Map (EDR 2012)
1920s	Log yard operations begin in Port of Port Angeles Log Yard	Historical Environmental Summary Report, Port of Port Angeles Marine Terminal Log Yard (Shannon & Wilson 1993)
1921	Washington Pulp and Paper Corporation	1924 Certified Sanborn Map (EDR 2012)
1924	Angeles Gravel and Supply Co.	1924 Certified Sanborn Map (EDR 2012)
1924	Washington Mills Co. Abandoned Shingle Mill is now Foreman Mill Co. Shingle Mill	1924 Certified Sanborn Map (EDR 2012)
1924	Port Angeles Cooperage Company	1924 Certified Sanborn Map (EDR 2012)
1924	Olympic Lumber Co. Saw Mill	1924 Certified Sanborn Map (EDR 2012)
1929	Olympic Forest Products Co.	Port Angeles Thumbnail History (HistoryLink 2013)
1930	Shell Oil Co.	1930 Certified Sanborn Map (EDR 2012)
1930	Associated Oil Co.	1930 Certified Sanborn Map (EDR 2012)
1930	Richfield Oil Co.	1930 Certified Sanborn Map (EDR 2012)
1930	Port of Port Angeles Municipal Wharf	1930 Certified Sanborn Map (EDR 2012)
1930	Puget Sound Mills & Timber Co. Saw, Shingle, and Planing Mills now The Charles Nelson Co. Saw and Planing Mills	1930 Certified Sanborn Map (EDR 2012)
1930	Port Angeles Cooperage Co. is now Western Cooperage Co.	1930 Certified Sanborn Map (EDR 2012)
1930	Port Angeles Western RR. Co. Engine and Car Shops	1930 Certified Sanborn Map (EDR 2012)
1930	Crescent Boxboard Company is now Fibreboard Paper Products Corp.	1930 Certified Sanborn Map (EDR 2012)
1930	Foreman Mill Co. Shingle Mill is now Cresent Logging Co. Shingle Mill	1930 Certified Sanborn Map (EDR 2012)
1935	U.S. Coast Guard Air Station	Port Angeles Harbor Sediment Characterization Study (Ecology 2012a)
1937	Rayonier, Inc. formed with merger of Olympic Forest Products Company and two independent companies	Current Situation/Site Conceptual Site Model Report, Rayonier Port Angeles Mill Site (Foster Wheeler Environmental Corporation 1997)
1941	Peninsula Plywood Co.	Marine Trades Area Site Port Angeles, Washington Remedial Investigation/Feasibility Study (Floyd Snider 2012)
1949	General Petroleum Corp.	1949 Certified Sanborn Map (EDR 2012)
1949	Western Cooperage Co. is now Port Angeles Shingle Co.	1949 Certified Sanborn Map (EDR 2012)
1949	Natural Gas Washington	1949 Certified Sanborn Map (EDR 2012)
1949	The Texas Co.	1949 Certified Sanborn Map (EDR 2012)
1949	Union Oil Co.	1949 Certified Sanborn Map (EDR 2012)
1949	The Charles Nelson Co. Saw and Planing Mills is now Port Angeles Forest Products, Inc.	1949 Certified Sanborn Map (EDR 2012)
1949	Washington Pulp and Paper Corp. is now Crown Zellerbach Corporation Pulp & Paper Mill	1949 Certified Sanborn Map (EDR 2012)
1952	Port Angeles Shingle Co. now Standard Shingle Co.	1952 Certified Sanborn Map (EDR 2012)
1958	Port Angeles Forest Products, Inc. is now Merrill & Ring Western Lumber Co. (M & R)	Peninsula Daily News (Ollikainen 2011)
1964	Associated Oil Co. is now Tidewater Associated Oil Co.	1964 Certified Sanborn Map (EDR 2012)
1968	Rayonier is now ITT Rayonier	Port Angeles Harbor Sediment Characterization Study (Ecology 2012a)
1970	Fibreboard closed, property purchase by M & R	Memorandum re: Investigation of Reported Marine Invertebrate Kill at Old Fiberboard Dock, Port Angeles, Washington
1980s	Majority of bulk fuel operations terminated	(Ecology 1973) Marine Trades Area Site Port Angeles, Washington Remedial Investigation/Feasibility Study (Floyd Snider 2012)
1988	Daishowa buys Crown Zellerbach Mill and it becomes Nippon Paper Industries USA Co., LLC (NPISUA) Peninsula Plywood is now K Ply	Environmental Sampling Report for Nippon Paper Industries USA (Anchor 2008)
1989	,	Marine Trades Area Site Port Angeles, Washington Remedial Investigation/Feasibility Study (Floyd Snider 2012)
1997	Rayonier ceases production	Current Situation/Site Conceptual Site Model Report, Rayonier Port Angeles Mill Site (Foster Wheeler Environmental Corporation 1997)
2008	K Ply ceases plywood and veneer manufacturing operations	Marine Trades Area Site Port Angeles, Washington Remedial Investigation/Feasibility Study (Floyd Snider 2012)
2010	K Ply operations restarts under new management, Peninsula Plywood Group, LLC (PenPly)	Marine Trades Area Site Port Angeles, Washington Remedial Investigation/Feasibility Study (Floyd Snider 2012)
2011	PenPly ceases operations	Marine Trades Area Site Port Angeles, Washington Remedial Investigation/Feasibility Study (Floyd Snider 2012)

Table 2
Active Waterfront NPDES Permits within the RI/FS Study Area

Facility	Permit Number	Permit Type	Analytes Required
City of Port Angeles	WAR045028	Western Washington Phase II Municipal Stormwater Permit	The City of Port Angeles is currently not required to conduct water sampling or other testing. Effective August 1, 2013, monitoring will be required, either as part of the Regional Stormwater Management Program or as designed by the City of Port Angeles (to be determined).
Former Pen Ply LLC	WAR012255	Industrial GP	Turbidity, pH, Oil Sheen, Total Copper, Total Zinc.
American Gold Seafoods, LLC	WA0040894	Net Pens NDPES IP	Dissolved Oxygen.
Pettit Oil Company	WAR006702	Industrial GP	Turbidity, pH, Oil Sheen, Total Copper, Total Zinc.
City of Port Angeles Phase 1 CSO Project	WA0041068	Industrial NPDES IP	Flow, BOD, TSS, Arsenic, Cadmium, Chromium, Copper, Cyanide, Lead, Mercury, Molybdenum, Nickel, Selenium, Silver, Zinc, pH, Turbidity, Phenols, Priority Pollutants—VOCs, SVOCs, Pesticides, PCBs, TPH, Dioxins.
Port of Port Angeles Boatyard	WAG031027	Boatyard GP	Total Copper, Total Lead, Total Zinc, BOD, Nitrates.
Port of Port Angeles Marine Trades	ST0006190	Industrial to POTW/PRIVATE SWDP IP	No discharges. Permit for planned but never constructed Wash-Down, Multipurpose Work Pad at Marine Terminals 1 and 3. Permit requires sampling discharges for flow, TSS, pH, oil and grease, and metals.
Port of Port Angeles Marine Terminal	WAR000337	Industrial GP	Turbidity, pH, Oil Sheen, Total Copper, Total Zinc.
Port of Port Angeles Marine Terminal Log	WAR000191	Industrial GP	Turbidity, pH, Oil Sheen, Total Copper, Total Zinc.
Port of Port Angeles Terminal 5	WAR004623	Industrial GP	Turbidity, pH, Oil Sheen, Total Copper, Total Zinc.
Port of Port Angeles Terminal 5 Log	WAR004570	Industrial GP	Turbidity, pH, Oil Sheen, Total Copper, Total Zinc.
Port of Port Angeles Terminal 7	WAR000314	Industrial GP	Turbidity, pH, Oil Sheen, Total Copper, Total Zinc.
Westport Shipyard Inc.	WAR006713	Industrial GP	Turbidity, pH, Oil Sheen, Total Copper, Total Zinc.
Westport Shipyard Interior Plant	WAR006714	Industrial GP	Turbidity, pH, Oil Sheen, Total Copper, Total Zinc.

Abbreviations:

BOD Biological oxygen demand

CSO Combined Sewer Overflow

GP General Permit

IP Individual Permit

NPDES National Pollution Discharge Elimination System

PCB Polychlorinated biphenyl

POTW Publicly Owned Treatment Works

RI/FS Remedial Investigation/Feasibility Study

SVOC Semivolatile organic compound

SWDP State Waste Discharge Limit

TPH Total petroleum hydrocarbons

TSS Total Suspended Solids

VOC Volatile organic compound

Table 3
Historical Surveys of Environmental Conditions in Port Angeles Harbor, 2002–Present

								Analyte Groups					
Study Name ¹	Ecology EIM Study ID	Year Sampled	Sample Type	Collection Depths Described	Sample Number ²	Metals	PCBs	Pesticides ³	SVOCs	Dioxins/ Furans	Bioassay		
American Gold Seafoods 2007 NPDES Sampling at Puget Sound Salmon Net Pens	AGS_NPDES_2007	2007	Sediment	0–2 cm	9 (5 reps each)	Х							
NPDES Sampling during 2010: American Gold Seafoods Net-Pen Sites in Puget Sound	AGS_NPDES_2010	2010	Sediment	0–2 cm	8 (2 to 5 reps each)	Х							
Cypress Ediz Hook Smolt 2003 NPDES Monitoring	CIPA2003	2003	Sediment	0–2 cm	18	Х							
NOAA Mussel Watch Program	NOAA-Mussel-1986-08	2006	Sediment	0–30 cm	1	Х	Х	Х	Х				
Former Rayonier Mill Phase 2 Addendum RI	PAMILLRI	2006	Sediment	0–10 cm	72		Х			Х			
Port Angeles Harbor Sediment Investigation	PASED08	2008	Sediment	0–302 cm (variable)	201	Х	Х	X	Х	Х	Х		
Port Angeles NPDES Sediment Analysis	PA_STP04	2003-2004	Sediment	0–2 cm	13	Х	Х		Х		Х		
City of Port Angeles 2010 NPDES Permit WA- 0023973 Sediment Characterization	PA_STP10	2010	Sediment	010 cm	3	Х	Х		Х		Х		
Environmental Baseline Investigation DNR Lease 22-077766	PORT ANGELES DNR08	2008	Sediment	0–52 inches (variable)	43	Х	Х		Х	Х			
The Puget Sound Assessment and Monitoring Program	PSAMP_SP	2002–2003	Sediment	0–3 cm (chemistry and bioassay); 0-17 cm (macroinvertebrate taxonomy)	33	Х	Х	Х	X		Х		
Former Rayonier Mill Site	RAYONR05	2002	Sediment	0-10 ft (variable)	104	Χ	Х	Х	Х	Х	Х		
Former Rayonier WWTP Outfall Sediment Baseline Monitoring	RAYSED09	2010	Sediment	0–10 cm	7	Х	Х		Х	Х	Х		

Notes:

- 1 Source: Ecology EIM System database.
- 2 Sample number reflects the number of sample IDs, and includes reference samples as applicable; not all samples were analyzed for all analyte groups indicated.
- 3 Organochlorine pesticides.

Abbreviations:

cm Centimeters

DNR Washington State Department of Natural Resources

Ecology Washington State Department of Ecology

EIM Environmental Information Management

ft Feet

N/A Not applicable

NOAA National Oceanic and Atmospheric Administration

NPDES National Pollutant Discharge Elimination System

PCB Polychlorinated biphenyl

RI Remedial Investigation

SVOC Semivolatile organic compound

WWTP Wastewater Treatment Plant

Table 4
Proposed Locations and Rationale for Full Suite Bioassays and Associated Chemical Analyses

				Cadmium	Mercury	Zinc	Phenol	PCBs, Sum of Congeners	Butyl Benzyl Phthalate	Existing Chemistry					
Region	Proposed Bioassay Station	Approximate Depth (ft below MLLW) ¹	Reference for Existing Data	SQS = 5.1 CSL = 6.7			SQS = 420 CSL = 1,200 mg/Kg OC	LAET = 130 2LAET = 1,000 μg/		Metals	PCBs (Aroclors or congeners)	Other SMS Analytes	Dioxin/ Furan	Chemical Analyses ^{2,3}	Rationale for Bioassay Analysis
Lagoon	LA02A-01	Shallow	Exponent 2008	7.6	0.6	_	_	na	-	٧	V ,	٧	٧	None	CSL exceedance.
	NPI-L1	Shallow	Exponent 2008	6.0	0.61	411	_	_	-	٧	٧	٧	٧	None	CSL exceedance.
Inner Harbor	BA02	9	New Station	na	na	na	na	na	na	na	na	na	na	SMS Chemicals	Mercury SQS exceedances at adjacent Stations NPI-PA1 and NPI-PA2. Results will represent this area.
	IE13A	80	Ecology 2012	_	1.90	610	_	-	-	٧	٧	٧	na	None	CSL exceedance.
	IE16A	63	Ecology 2012	-	1.30	-	-	-	-	٧	٧	٧	na	None	CSL exceedance; buried wood pulp.
	MA03A	44	Ecology 2012	_	_	-	610	1	-	٧	٧	٧	٧	None	SQS exceedance.
	MA04A	36	Ecology 2012	-	_	-	740	1	670	٧	٧	٧	٧	None	SQS exceedance.
	BA08	47	New Station	na	na	na	na	na	na	na	na	na	na	SMS Chemicals	PCB SQS exceedances at adjacent Stations WP-01-SD and WP-03-SD. Results will represent this area.
	NPI-PA3	25	Exponent 2008	8.1	1.49	1,660	I	1	-	٧	٧	٧	٧	None	CSL exceedance.
	NPI-PA4	46	Exponent 2008	6.9	2.65	1,330	-	-	-	٧	٧	٧	٧	None	CSL exceedance.
	NPI-PA6	47	Exponent 2008	_	1.26	-	-	-	-	٧	٧	٧	٧	None	CSL exceedance.
	NPI-PA8	23	Exponent 2008	_	0.67	-	I	1	-	٧	٧	٧	٧	None	CSL exceedance.
	NPI-PA9	31	Exponent 2008	-	1.10	-	ı	ı	-	٧	٧	٧	٧	None	CSL exceedance.
	NPI-PA10	25	Exponent 2008	_	0.66	-	-	-	-	٧	V	٧	٧	None	CSL exceedance.
	SPI03	40	New Station	na	na	na	na	na	na	na	na	na	na	None	Area of wood debris accumulation off-shore of Ediz Hook.
	SPI04	40	New Station	na	na	na	na	na	na	na	na	na	na	None	Area of wood debris accumulation off-shore of Ediz Hook.
	WP-05-SD	59	Malcolm Pirnie 2007	na	na	na	na	-	na	na	٧	na	٧	SMS Chemicals Except PCBs	Buried wood pulp.
	WP-06-SD	28	Malcolm Pirnie 2007	na	na	na	na	240	na	na	٧	na	٧	SMS Chemicals Except PCBs	LAET exceedance.
	WP-07-SD	53	Malcolm Pirnie 2007	na	na	na	na	1	na	na	٧	na	٧	SMS Chemicals Except PCBs	Spatial data gap.
	WP-11-SD	25	Malcolm Pirnie 2007	na	na	na	na	2,930	na	na	V	na	٧	SMS Chemicals Except PCBs	2LAET exceedance.

Notes:

Exceeds SQS criteria.

Exceeds CSL criteria.

- Concentration less than SMS criteria.
- $\sqrt{}$ Existing chemistry present (since 2002).
- 1 Depths are based on visual review of digital bathymetric contours, which were derived from the U.S. Department of Commerce, National Ocean and Atmospheric Administration, National Ocean Service Bathymetric Fishing Map (1990).
- 2 An aliquot of sediment from each sampling location will be archived for possible future chemical analysis.
- 3 Sediment conventional parameters, grain size, and porewater ammonia and sulfides will be analyzed at all locations.

Abbreviations:

2LAET Second lowest apparent effects threshold

CSL Cleanup Screening Level

ft Feet

LAET Lowest apparent effects threshold

μg/Kg Micrograms per kilogram

mg/Kg Milligrams per kilogram

MLLW Mean lower low water

na Not analyzed

OC Organic carbon

PCB Polychlorinated biphenyl

SMS Sediment Management Standards

SQS Sediment Quality Standards

Table 5 Proposed SPI Stations

		Proposed SPI Stations				
Stations Proposed for SPI or Bioassay Sampling	Reference for Existing Data	SPI or Sediment Grab Wood Debris Observations	Successional Stage	Apparent RPD (cm)	Included in GeoSea Wood Distribution Area? ¹	Percent Silt and Clay
SPI Re-occupation 2	SAIC 1999	Sparse, scattered wood pieces on surface	INDET	5.59	No	
3	SAIC 1999	Sparse, scattered wood pieces on surface	INDET	3.77	No	
5	SAIC 1999	Sparse, scattered wood pieces on surface	<u> </u>	2.03	Yes	
6	SAIC 1999 SAIC 1999	Sparse, scattered wood pieces on surface	I on III	2.46	No	
7	SAIC 1999	Sparse, scattered wood pieces on surface	I	2.04	No	
8	SAIC 1999	Large wood piece on surface	Azoic	0	Yes	
9	SAIC 1999	Pulp/bacterial mat	INDET	INDET	Yes	
10	SAIC 1999	None	I on III	0.54	Yes	
11	SAIC 1999	Moderate pulp mixed with sediment		3.23	Yes	
12	SAIC 1999	Pulp/bacterial mat	Azoic	0	Yes	
13	SAIC 1999	Wood chips mixed in wood pulp	Azoic	0	Yes	
14	SAIC 1999	Trace pulp mixed in top 5 cm	I on III	1.23	Yes	
15	SAIC 1999	Moderate pulp mixed with sediment	l on III	2.62	Possibly	
16 17	SAIC 1999 SAIC 1999	Trace pulp mixed in top 3 cm None	l on III	2.7 1.97	Yes Yes	
18	SAIC 1999 SAIC 1999	None	I on III	0.57	Yes	
30	SAIC 1999	Buried pulp layer	I on III	6.99	Yes	
38	SAIC 1999	Pulp/bacterial mat	INDET	INDET	Yes	
39	SAIC 1999	Pulp/bacterial mat	l	2.95	Yes	
40	SAIC 1999	Trace pulp mixed in top 5 cm	<u>.</u> 	0	Yes	
41	SAIC 1999	Sparse wood chips mixed in trace pulp > 6.5 cm	I	2	Yes	
42	SAIC 1999	Trace pulp/bacterial mat		0	Yes	
43	SAIC 1999	Trace pulp mixed in > 8.6 cm	Azoic	0	Yes	
44	SAIC 1999	Sparse pulp mixed in top 4.8 cm	Ī	4.85	Yes	
45	SAIC 1999	Buried pulp layer		1	Yes	
46	SAIC 1999	Sparse, scattered wood pieces on surface	I on III	3.65	Yes	
47	SAIC 1999	Sparse, scattered wood pieces on surface	<u> </u>	2.49	Yes	
48	SAIC 1999	Sparse, scattered wood pieces on surface	<u> </u>	3.58	Possibly	
50	SAIC 1999	Sparse pulp and wood pieces in top 3 cm	<u> </u>	3.49	Yes	
51 52	SAIC 1999 SAIC 1999	Buried pulp layer	<u> </u>	2.25 3.37	Possibly Possibly	
57	SAIC 1999 SAIC 1999	Buried pulp layer	l on III	4.13	Possibly	
58	SAIC 1999 SAIC 1999	Buried pulp layer Sparse, scattered wood pieces on surface	I on III	2.92	Possibly	
59	SAIC 1999 SAIC 1999	Sparse, scattered wood pieces on surface	I on III	3.15	Yes	
61	SAIC 1999	Sparse, scattered wood pieces on surface	INDET	INDET	No	
63	SAIC 1999	Sparse pulp mixed in > 16.8 cm	I on III	3.56	Yes	
67	SAIC 1999	Trace pulp mixed in 0.5 cm		2.8	Yes	
72	SAIC 1999	None	I on III	2.6	Possibly	
77	SAIC 1999	Sparse, scattered wood pieces on surface		2.21	No	
82	SAIC 1999	None	I on III	2	Yes	
84	SAIC 1999	None		0	Yes	
91	SAIC 1999	Pulp	INDET	INDET	Yes	
92	SAIC 1999	Trace pulp mixed in > 20 cm	I on III	0.2	Yes	
95	SAIC 1999	Trace pulp mixed in top 7 cm	INDET	0	Yes	
New SPI Stations N				T		
SPI01					Yes	
SPI02					Yes	
SPI05 SPI06					Yes Yes	
SPI and Full Suite E					168	
LA02A-01	Exponent 2008				Yes	
NPI-L1	Exponent 2008	Few wood bark/wood fiber, some wood fragments		< 0.5	Yes	
BA02					Yes	
IE13A	Ecology 2012a	Red rock and sawdust; ~75% wood debris		1	Yes	59.8
IE16A	Ecology 2012a	70% sawdust present		1.5	Yes	66.5
MA03A	Ecology 2012a	None		3	Yes	71.1
MA04A	Ecology 2012a	Significant wood debris (~90%)			Yes	58.4
BA08					Yes	
NPI-PA3	Exponent 2008	~1–2 mm wood mat, substantial wood fiber		0	Yes	
NPI-PA4	Exponent 2008	Few wood fragments		0.5	Yes	
NPI-PA6	Exponent 2008	Wood fragments			Yes	
NPI-PA8	Exponent 2008	Wood fragments		0.2–0.3	Yes	
NPI-PA9	Exponent 2008	Large wood piece, pulp, some wood fragments, fibers		0.5	Yes	
NPI-PA10 SPI03	Exponent 2008	Bark chips, wood		< 0.1	Yes Yes	
SPI03 SPI04		 			Yes Yes	
WP-05-SD	Malcolm Pirnie 2007	 None			Yes	64.7
WP-05-SD	Malcolm Pirnie 2007	Wood bark			Yes	64.8
WP-00-SD	Malcolm Pirnie 2007	None			Yes	68.3
	Malcolm Pirnie 2007	Large wood chunks			Yes	48.6
SPI and Larval Bioa		- 0 / 2				- 1 -
BA01A	Ecology 2012a	None		1	No	71.5
BL01A	Ecology 2012a	Approximately 30% wood debris			Yes	57.2
BL03A	Ecology 2012a	Trace amount of wood debris		1	Yes	71.1
BL04A	Ecology 2012a	None			Yes	5.6
BL06A	Ecology 2012a	None		1.5	Possibly	62.3
EH02A	Ecology 2012a	None		3	No	9.7
FP01A	Ecology 2012a	Approximately 1% wood debris		2	No	10.3
IE03A	Ecology 2012a	Wood debris (bark) on sediment surface		1	Yes	65.6
IE04A	Ecology 2012a	Significant (up to 50%) wood		0.1	Yes	67.9
IE06A	Ecology 2012a	Approximately 75% wood			Yes	42.5
IE07A	Ecology 2012a	95% wood debris			Yes	17.9
IE09A	Ecology 2012a Ecology 2012a	Trace wood debris None		1.5	Yes No	66.5 78.2
IE14A	Ecology 2012a Ecology 2012a					
IE15A IH02A	Ecology 2012a Ecology 2012a	Approximately 5% wood debris 10% wood debris		1	Possibly Yes	74.7 62
IH03A	Ecology 2012a Ecology 2012a	Wood chips and wood debris up to 90%		0.3	Yes	42.9
IH06A	Ecology 2012a	None			Yes	45.9
KP01A	Ecology 2012a	None		2	Yes	70.7
KP02A	Ecology 2012a	20% wood debris		2	Yes	61.4
•				+		

Table 5 **Proposed SPI Stations**

Stations Proposed for SPI or Bioassay Sampling	Reference for Existing Data	SPI or Sediment Grab Wood Debris Observations	Successional Stage	Apparent RPD (cm)	Included in GeoSea Wood Distribution Area? ¹	Percent Silt and Clay
SPI and Larval Bioa	assay Re-test (continue	ed)				
KP05A	Ecology 2012a	Trace wood debris			Yes	70.9
KP06A	Ecology 2012a	None		1.5	No	61.4
LA02A	Ecology 2012a	Trace wood debris		0	Yes	69.7
MA01A	Ecology 2012a	None		0	No	23.9
MA02A	Ecology 2012a	Approximately 80% wood debris			Possibly	74.1
MA05A	Ecology 2012a	None		0.3	Yes	73.5
MA06A	Ecology 2012a	Approximately 5% wood		1	No	66.7
CSO-006					No	

Notes:

- -- Not available.
- 1 Very approximate; locations have not yet been overlaid with GeoSea distribution area in GIS.

- Abbreviations:
 cm Centimeter
 GIS Geographic information system
 INDET Indeterminate

 - mm Millimeter

 - RPD Redox Potential Discontinuity SPI Sediment Profile Imaging

Table 6
Proposed Bioaccumulation Stations

			Existing	Chemistry			Activated
Region	Proposed Bioaccumulation Station	Reference for Existing Data	PCBs (Aroclors or congeners)	Dioxins and Furans (congeners)	Sediment Chemical Analyses ¹	Bioaccumulation and SPME Analyses ²	Carbon Treatability Testing ³
Lagoon	LA01A-01	Exponent 2008	$\sqrt{}$	$\sqrt{}$	Х	X	
Lagoon	LA03A-01	Exponent 2008	$\sqrt{}$	$\sqrt{}$	Х	X	Х
	IE07A	Ecology 2012a	$\sqrt{}$	$\sqrt{}$	Х	X	
	IE12A	Ecology 2012a	$\sqrt{}$	$\sqrt{}$	Х	X	
	IH01A	Ecology 2012a			Х	X	Х
	IH06A	Ecology 2012a			Х	X	
	MA01A	Ecology 2012a	V	V	Х	X	
	MA03A	Ecology 2012a	V	V	Х	X	
Inner Harbor	NPI-PA1	Exponent 2008	$\sqrt{}$	$\sqrt{}$	Х	X	
	NPI-PA3	Exponent 2008	$\sqrt{}$	$\sqrt{}$	Х	X	
	NPI-PA4	Exponent 2008	$\sqrt{}$	$\sqrt{}$	Х	X	
	NPI-PA6	Exponent 2008	$\sqrt{}$	$\sqrt{}$	Х	Х	
	NPI-PA8	Exponent 2008	$\sqrt{}$	$\sqrt{}$	Х	X	
	WP-05-SD	Malcolm Pirnie 2007	$\sqrt{}$	$\sqrt{}$	Х	X	
	WP-07-SD	Malcolm Pirnie 2007		V	Х	X	

Notes:

- $\sqrt{}$ Existing chemistry available (since 2002).
- X Proposed 2013 sample analyses.
- 1 Black carbon, PCB congeners, and dioxin/furan congeners will be analyzed in sediment, and an aliquot archived for possible future analyses.
- 2 PCB congeners and dioxin/furan congeners will be measured in tissue through laboratory bioaccumulation testing and in porewater via SPME devices.
- 3 Concurrent with the bioaccumulation and SPME testing, activated carbon treatability testing will also be performed.

Abbreviations:

PCB Polychlorinated biphenyl

SPME Solid Phase Microextraction

Western Port Angeles Harbor

Remedial Investigation/ Feasibility Study Work Plan

Figures





Port Angeles, Washington

L:\GIS\Projects\PI_PPAS\MXD\Task_5001\Figure 2 (1930 - 1949 Historical Waterfront Operations Map).mxd 3/13/2013

strategy • science • engineering

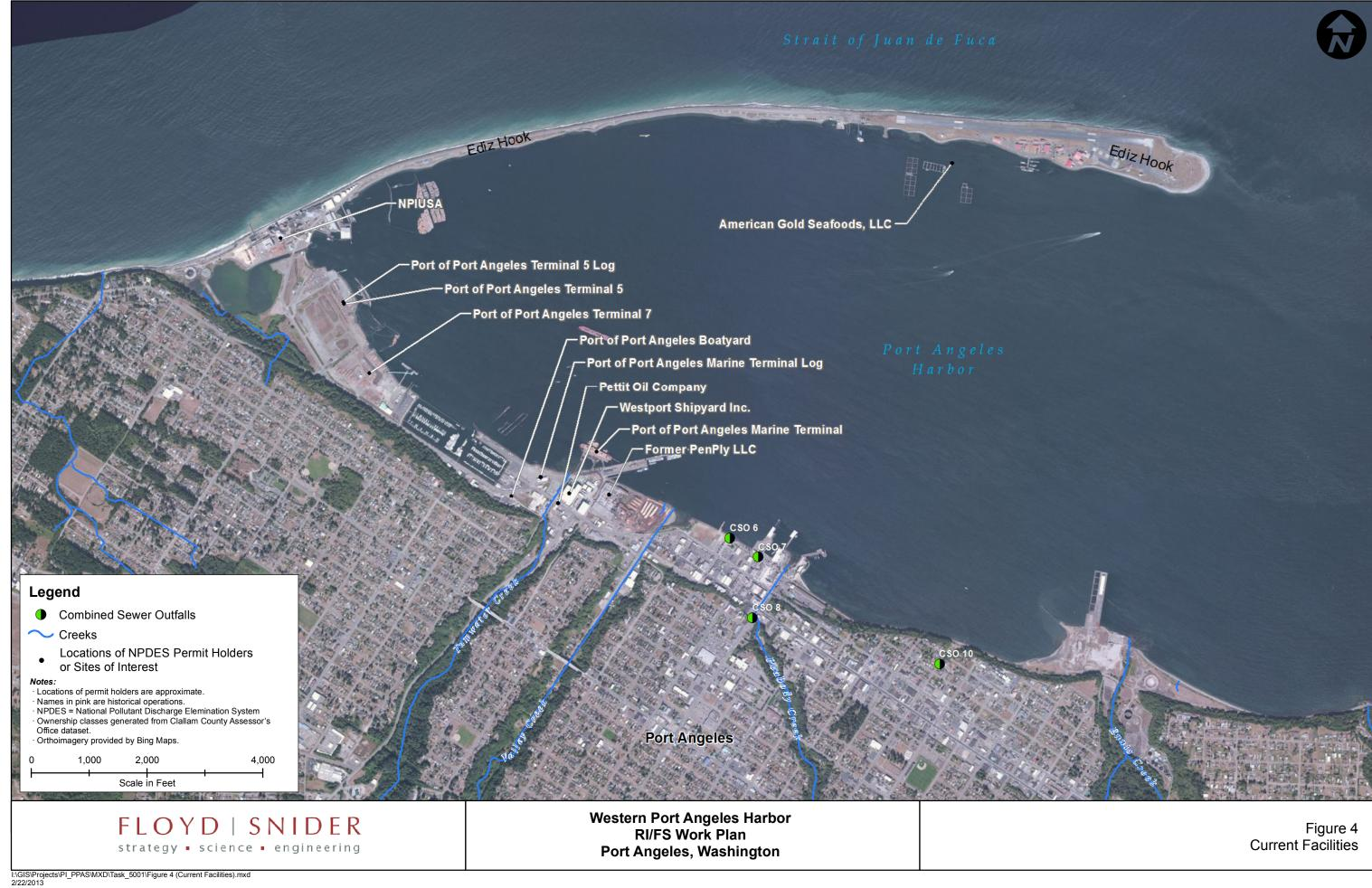
Historical Waterfront Operations Map 1930-1949

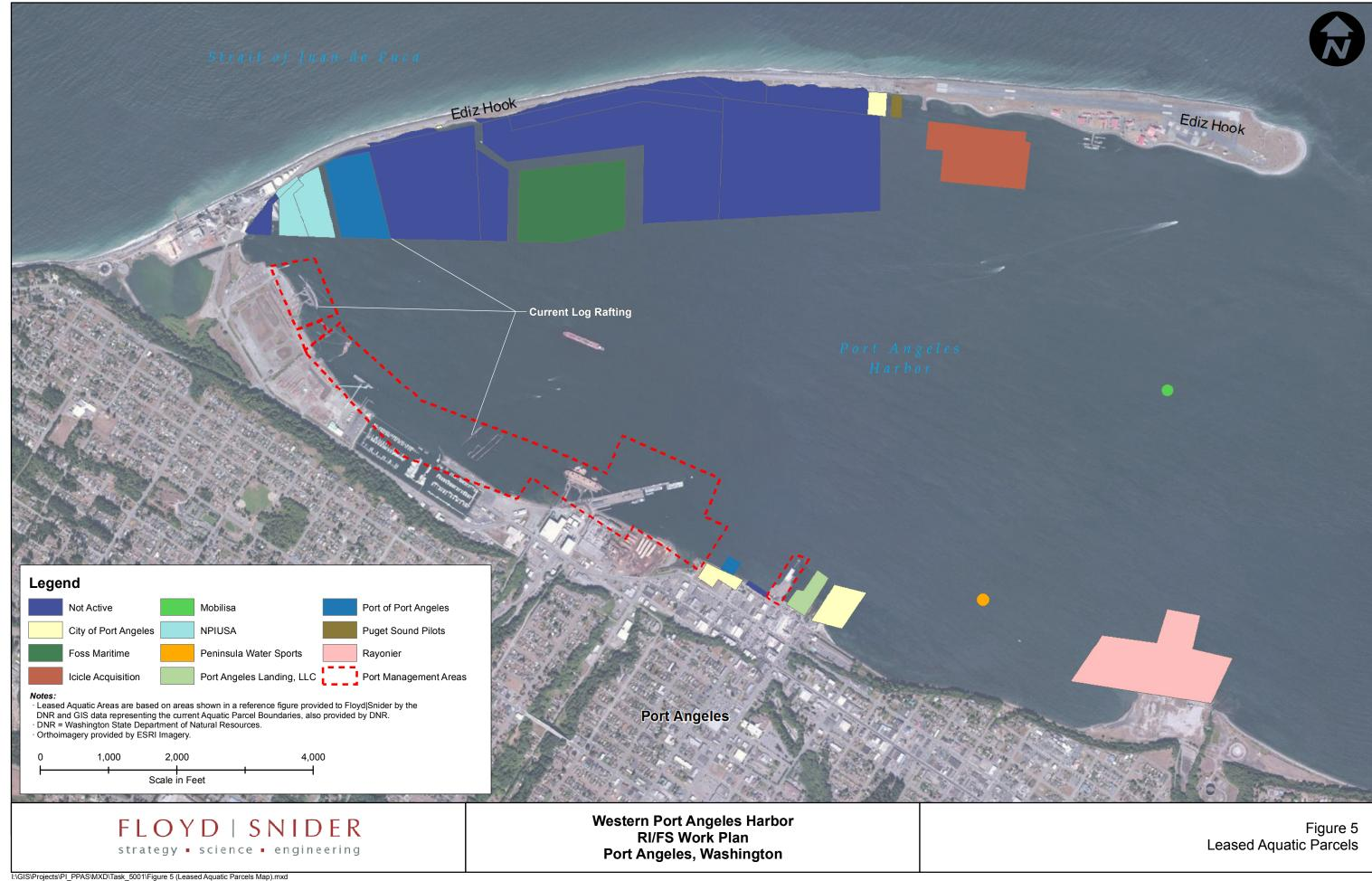


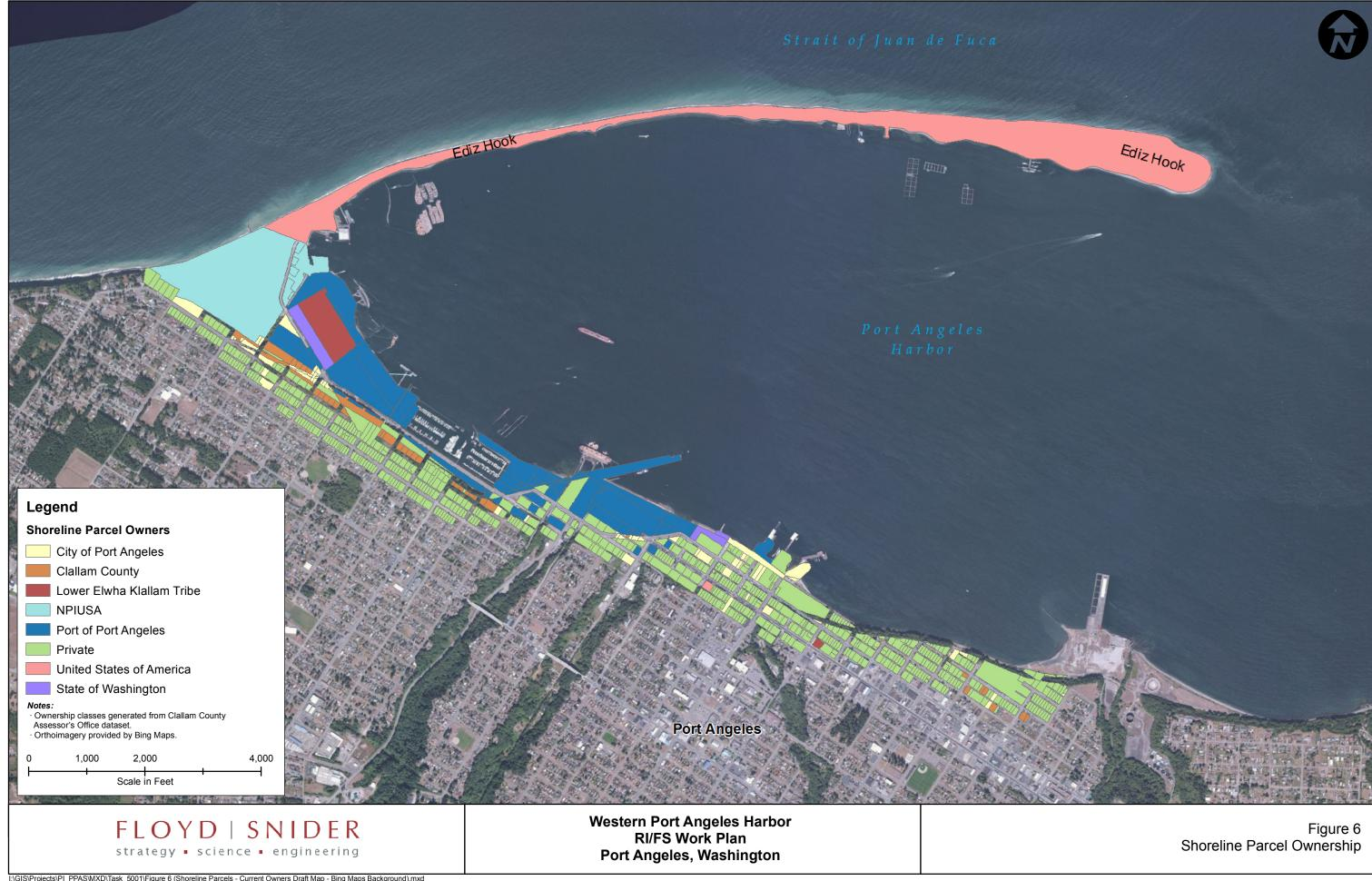
L:\GIS\Projects\PI_PPAS\MXD\Task_5001\Figure 3 (1950 - 1964 Historical Waterfront Operations Map).mxd 3/13/2013

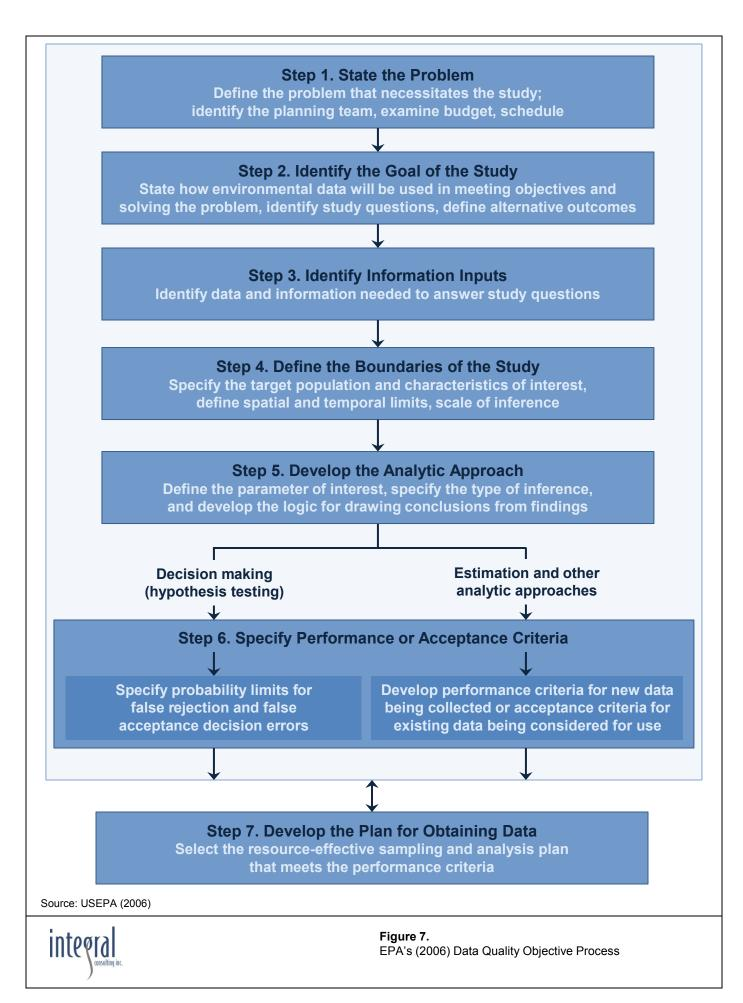
Historical Waterfront Operations Map 1950-1964

RI/FS Work Plan Port Angeles, Washington









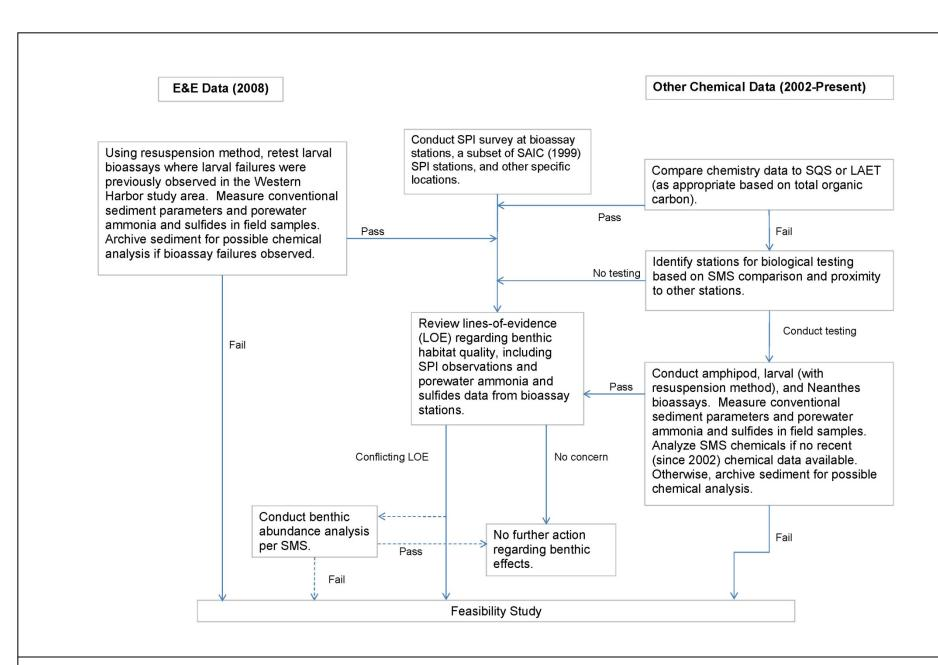




Figure 8.Decision Tree for Benthic Conditions in Western Port Angeles Harbor

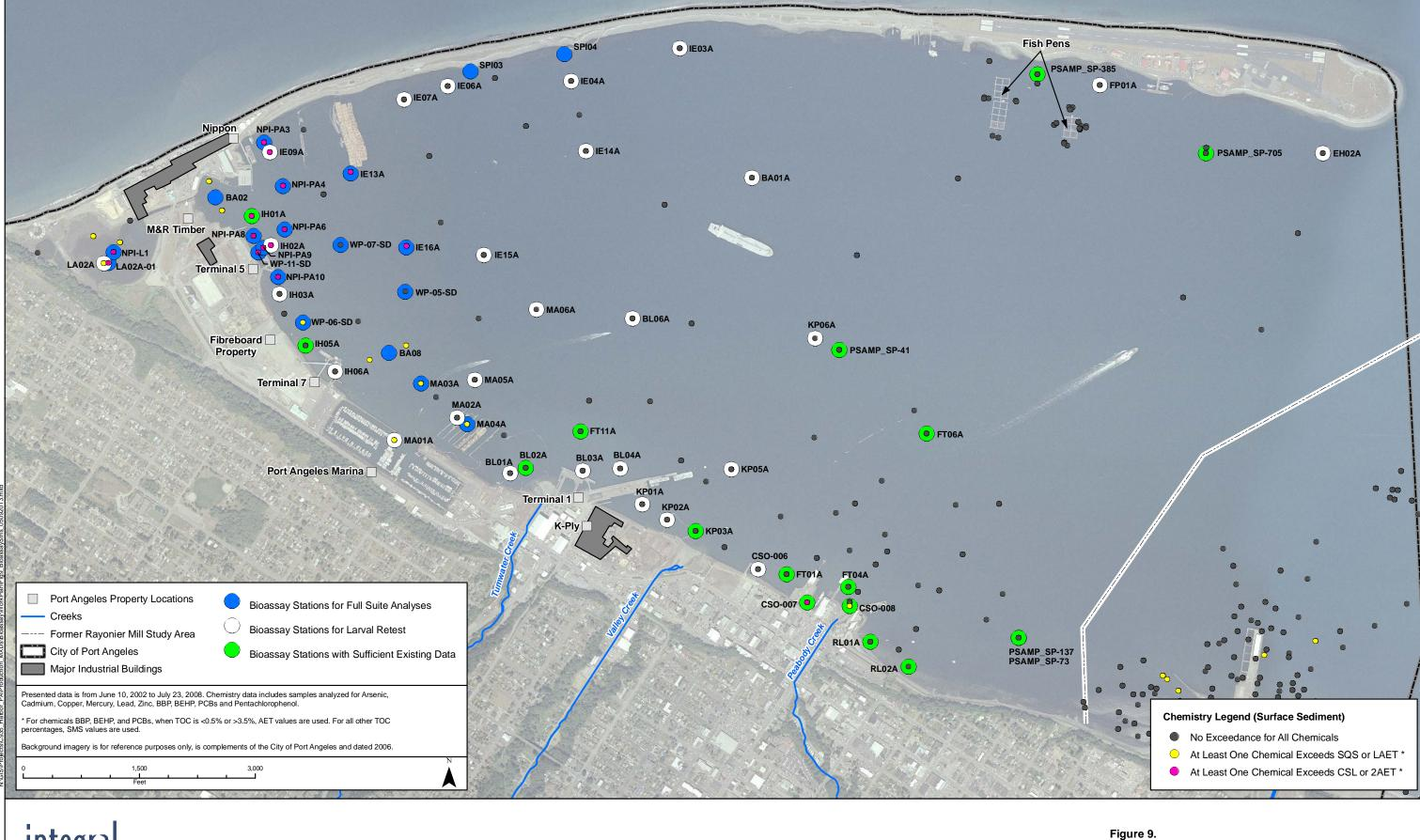




Figure 9.
Bioassay Sampling Locations
Western Port Angeles Harbor RI/FS Work Plan

