APPENDIX BHistorical Aerial Photos



Photocopy of photograph (Original print, Anacortes Museum.) The Standard Oil complex is forefront in this image with tanks, a Red Crown gasoline facility (part of Standard Oil) and Standard Oil Company offices in the lower right. Anacortes Iron Works (1019 3rd Street) is located behind the tanks at 3rd Street and O Avenue.

Notes:

1. This photo is for information purposes. It is intended to assist in showing Site and surrounding features discussed in an attached document. GeoEngineers, Inc. cannot guarantee the accuracy and content of electronic files. The master file is stored by GeoEngineers, Inc. and will serve as the official record of this communication.


Data Source: Anacortes Museum & Maritime Heritage Center

Historical Photograph – Circa 1909 Quiet Cove and Surrounding Area

Quiet Cove Site Anacortes, Washington







Photocopy of photograph (Original print, Port of Anacortes.) Brady's Anacortes Studio, Photographer, date unknown. Overview of Curtis Wharf and surrounding area. North section of main dock is intact; Sand and Gravel Wharf on the right. - Curtis Wharf, O & Second Streets, Anacortes, Skagit County, WA

Photo from Survey HABS WA-198-12

Notes:

1. This photo is for information purposes. It is intended to assist in showing Site and surrounding features discussed in an attached document. GeoEngineers, Inc. cannot guarantee the accuracy and content of electronic files. The master file is stored by GeoEngineers, Inc. and will serve as the official record of this communication.


Data Source: Library of Congress

Aerial Photograph - Circa 1920s Quiet Cove and Surrounding Area

Quiet Cove Site Anacortes, Washington







Overview of Quiet Cove and surrounding area. Reisner Petroleum Terminal to the south of Curtis Wharf is intact; Standard Oil Facility and railroad line in central potion of photograph. - O & Second Streets, Anacortes, Skagit County, WA

Photo from Anacortes Museum & Heritage Center

Notes:

1. This photo is for information purposes. It is intended to assist in showing Site and surrounding features discussed in an attached document. GeoEngineers, Inc. cannot guarantee the accuracy and content of electronic files. The master file is stored by GeoEngineers, Inc. and will serve as the official record of this communication.


Data Source: Anacortes Museum & Heritage Center

Aerial Photograph - Circa 1971 Quiet Cove and Surrounding Area

Quiet Cove Site Anacortes, Washington







Overview of Quiet Cove and surrounding area. Reisner Petroleum Terminal to the southwest of Curtis Wharf is no longer intact; Standard Oil Facility and railroad line in central potion of photograph. - O & Second Streets, Anacortes, Skagit County, WA

Photo from Washington State Deportment of Ecology Coastal Atlas https://fortress.wa.gov/ecy/coastalatlas/tools/ShorePhotos.aspx

Notes:

1. This photo is for information purposes. It is intended to assist in showing Site and surrounding features discussed in an attached document. GeoEngineers, Inc. cannot guarantee the accuracy and content of electronic files. The master file is stored by GeoEngineers, Inc. and will serve as the official record of this communication.

Data Source: Washington State Deportment of Ecology Coastal Atlas

Aerial Photograph – Circa 1977 Quiet Cove and Surrounding Area

Quiet Cove Site Anacortes, Washington







Overview of Quiet Cove and surrounding area. Standard Oil Facility and railroad line is no longer intact. - O & Second Streets, Anacortes, Skagit County, WA

Photo from Washington State Deportment of Ecology Coastal Atlas https://fortress.wa.gov/ecy/coastalatlas/tools/ShorePhotos.aspx

Notes:

1. This photo is for information purposes. It is intended to assist in showing Site and surrounding features discussed in an attached document. GeoEngineers, Inc. cannot guarantee the accuracy and content of electronic files. The master file is stored by GeoEngineers, Inc. and will serve as the official record of this communication.

Data Source: Washington State Deportment of Ecology Coastal Atlas

Aerial Photograph – Circa 1994 Quiet Cove and Surrounding Area

Quiet Cove Site Anacortes, Washington







Overview of Quiet Cove and surrounding area - O & Second Streets, Anacortes, Skagit County, WA

Photo from Washington State Deportment of Ecology Coastal Atlas https://fortress.wa.gov/ecy/coastalatlas/tools/ShorePhotos.aspx

Notes:

1. This photo is for information purposes. It is intended to assist in showing Site and surrounding features discussed in an attached document. GeoEngineers, Inc. cannot guarantee the accuracy and content of electronic files. The master file is stored by GeoEngineers, Inc. and will serve as the official record of this communication.


Data Source: Washington State Deportment of Ecology Coastal Atlas

Aerial Photograph – Circa 2001 Quiet Cove and Surrounding Area

Quiet Cove Site Anacortes, Washington







Overview of Quiet Cove and surrounding area - O & Second Streets, Anacortes, Skagit County, WA

Photo from Washington State Deportment of Ecology Coastal Atlas https://fortress.wa.gov/ecy/coastalatlas/tools/ShorePhotos.aspx

Notes:

1. This photo is for information purposes. It is intended to assist in showing Site and surrounding features discussed in an attached document. GeoEngineers, Inc. cannot guarantee the accuracy and content of electronic files. The master file is stored by GeoEngineers, Inc. and will serve as the official record of this communication.

Data Source: Washington State Deportment of Ecology Coastal Atlas

Aerial Photograph – Circa 2006 Quiet Cove and Surrounding Area

Quiet Cove Site Anacortes, Washington

